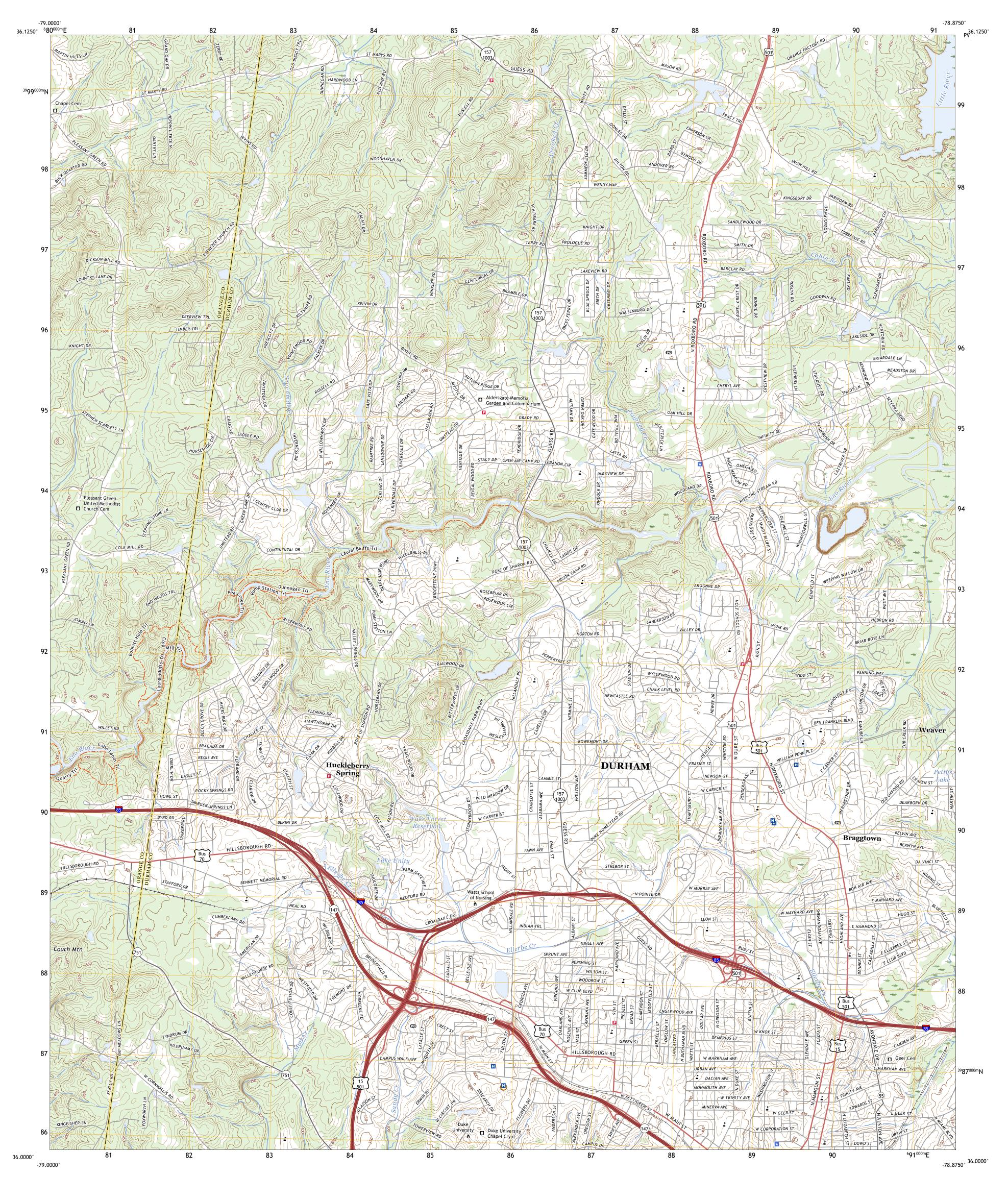
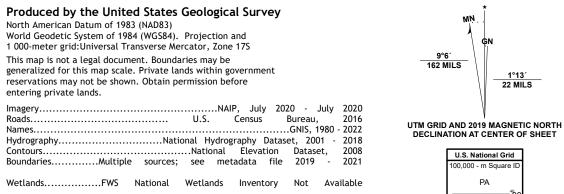
7.5-MINUTE SERIES





PV Grid Zone Designati 17S

North American Datum of 1983 (NAD83)

entering private lands.

Hydrography.....

Imagery.... Roads.....

Names.....

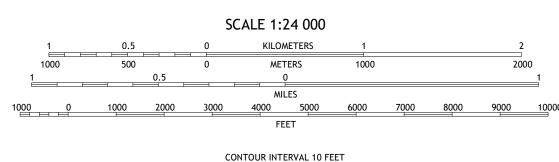
Boundaries...

Wetlands...

World Geodetic System of 1984 (WGS84). Projection and

1 000-meter grid:Universal Transverse Mercator, Zone 17S

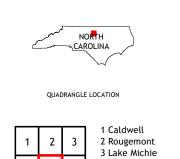
This map is not a legal document. Boundaries may be



NORTH AMERICAN VERTICAL DATUM OF 1988

This map was produced to conform with the

National Geospatial Program US Topo Product Standard.



ADJOINING QUADRANGLES

4 Hillsborough 5 Northeast Durham

6 Chapel Hill

7 Southwest Durham 8 Southeast Durham

