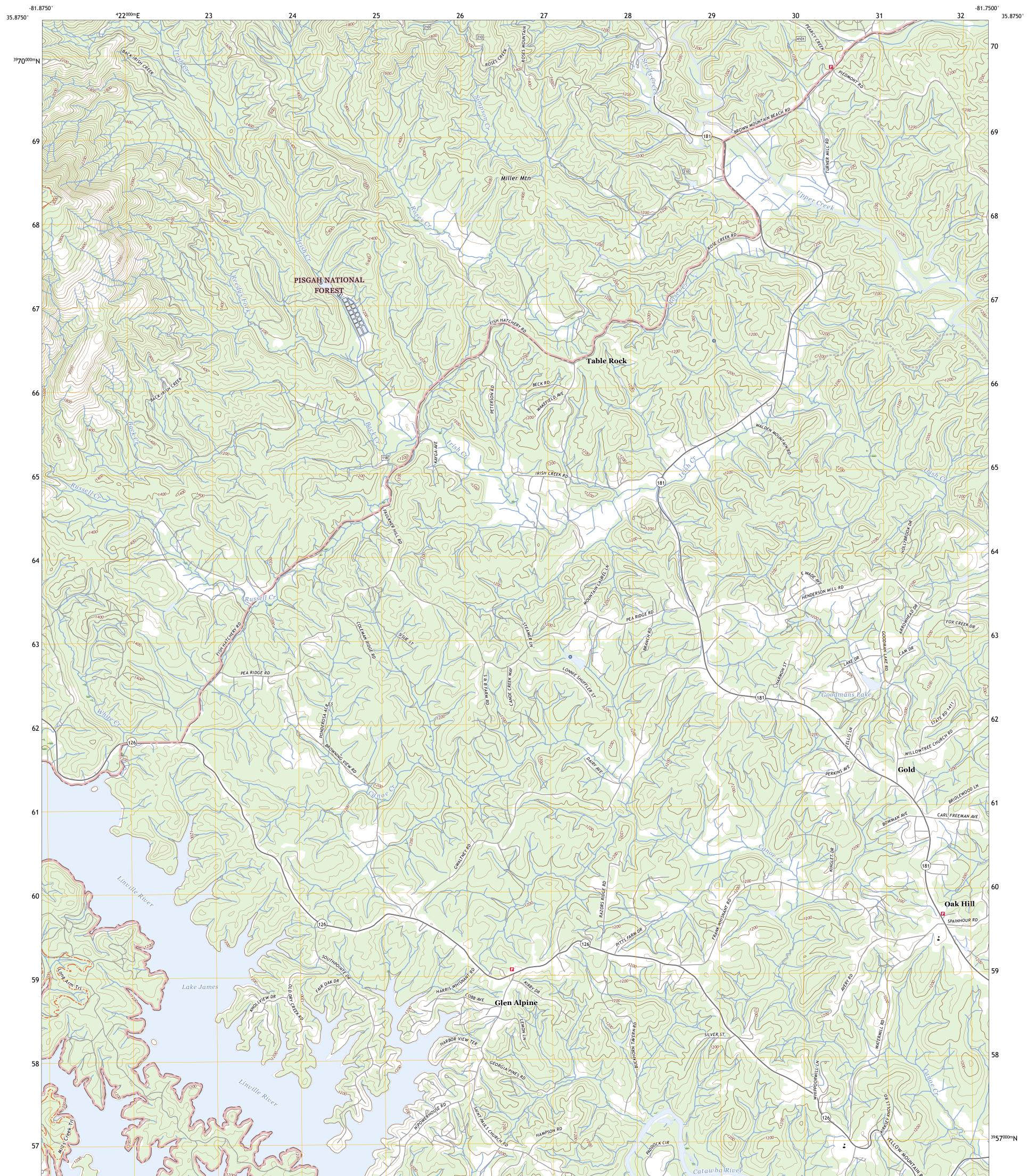




USEST SEPARCE USEST SEPARCE

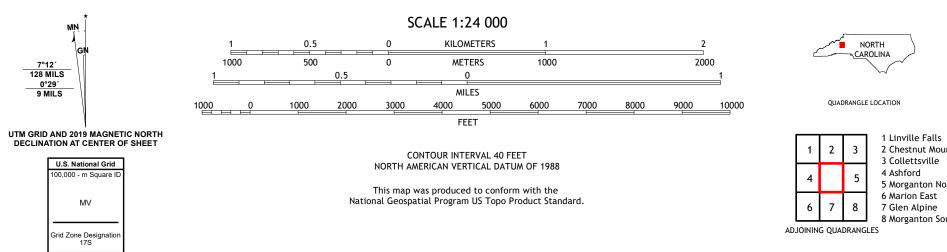
OAK HILL QUADRANGLE NORTH CAROLINA - BURKE COUNTY 7.5-MINUTE SERIES






Produced by the United States Geological Survey North American Datum of 1983 (NAD83) World Geodetic System of 1984 (WGS84). Projection and 1 000-meter grid:Universal Transverse Mercator, Zone 175 This map is not a legal document. Boundaries may be generalized for this map scale. Private lands within government reservations may not be shown. Obtain permission before entering private lands.

Wetlands......FWS National Wetlands Inventory Not Available



ROAD CLASSIFICATION





NSN. 7643016379060



1 Linville Falls 2 Chestnut Mountain

3 Collettsville 4 Ashford

5 Morganton North

8 Morganton South