

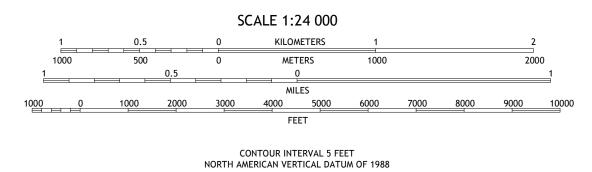


The National Map
US Topo

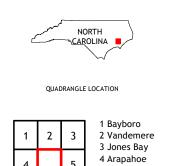




Grid Zone Designation



This map was produced to conform with the National Geospatial Program US Topo Product Standard, 2011. A metadata file associated with this product is draft version 0.6.18



ADJOINING QUADRANGLES

5 Broad Creek 6 Cherry Point

7 Merrimon

8 South River



