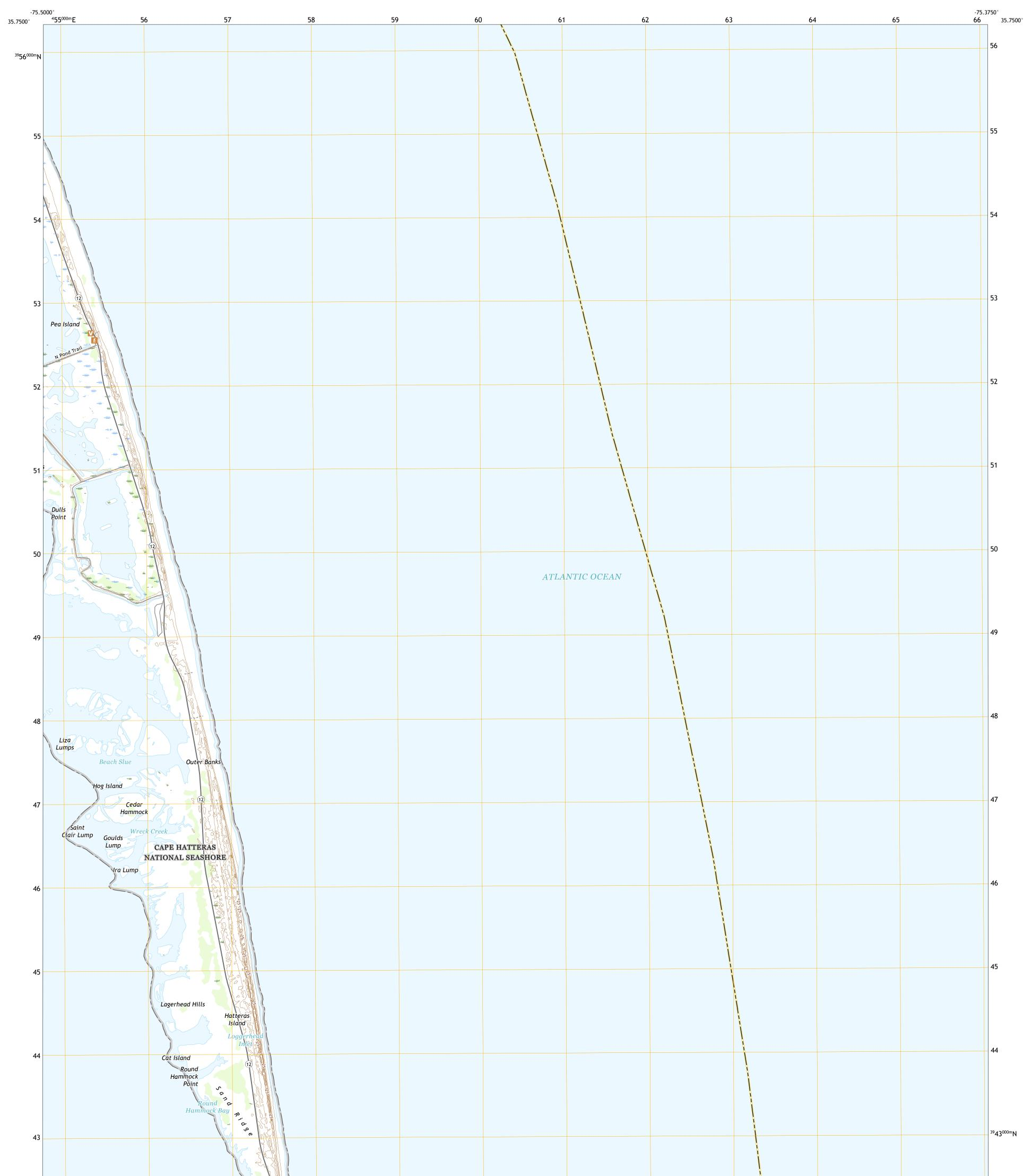





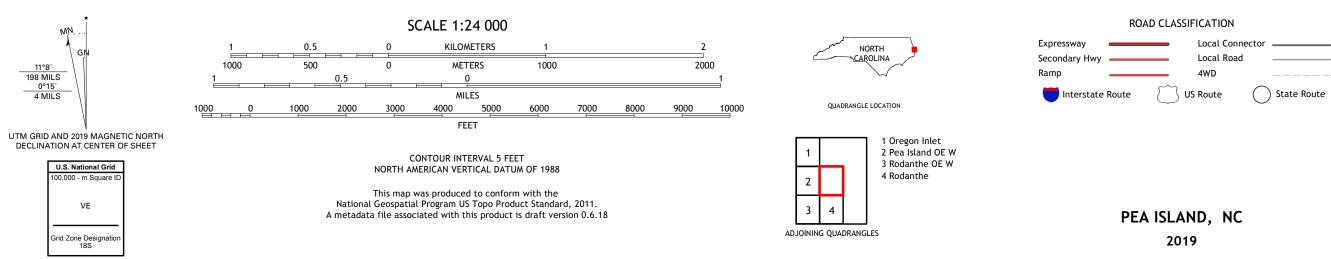
PEA ISLAND QUADRANGLE NORTH CAROLINA - DARE COUNTY 7.5-MINUTE SERIES





Produced by the United States Geological Survey North American Datum of 1983 (NAD83) World Geodetic System of 1984 (WGS84). Projection and 1 000-meter grid:Universal Transverse Mercator, Zone 18S This map is not a legal document. Boundaries may be generalized for this map scale. Private lands within government reservations may not be shown. Obtain permission before entering private lands.

ImageryNAIP, September 2016 - November 2016
Roads.Names.U.S.CensusBureau,
GNIS, 1980 - 2018
DEHydrography.NationalHydrography.NationalHydrography.Dataset,
2004 - 2018
Contours.Multiplesources;
seeBoundaries.FWSNationalWetlandsInventory1998 - 2009



NSN. 7 6 4 3 0 1 6 3 7 9 0 9 1 NGA REF NO. US GS X 2 4 K 6 1 9 6 2