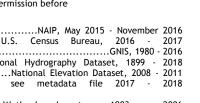





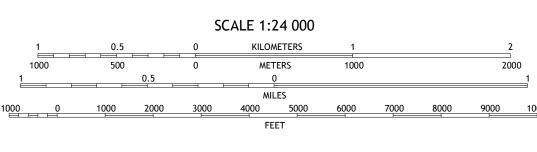
Produced by the United States Geological Survey

North American Datum of 1983 (NAD83) World Geodetic System of 1984 (WGS84). Projection and 1 000-meter grid:Universal Transverse Mercator, Zone 17S





Grid Zone Designatio 17S



CONTOUR INTERVAL 5 FEET NORTH AMERICAN VERTICAL DATUM OF 1988 This map was produced to conform with the National Geospatial Program US Topo Product Standard, 2011. A metadata file associated with this product is draft version 0.6.18





ROAD CLASSIFICATION

US Route

Secondary Hwy —

Interstate Route

Ramp

Local Connector _____

State Route

Local Road

4WD