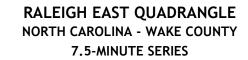
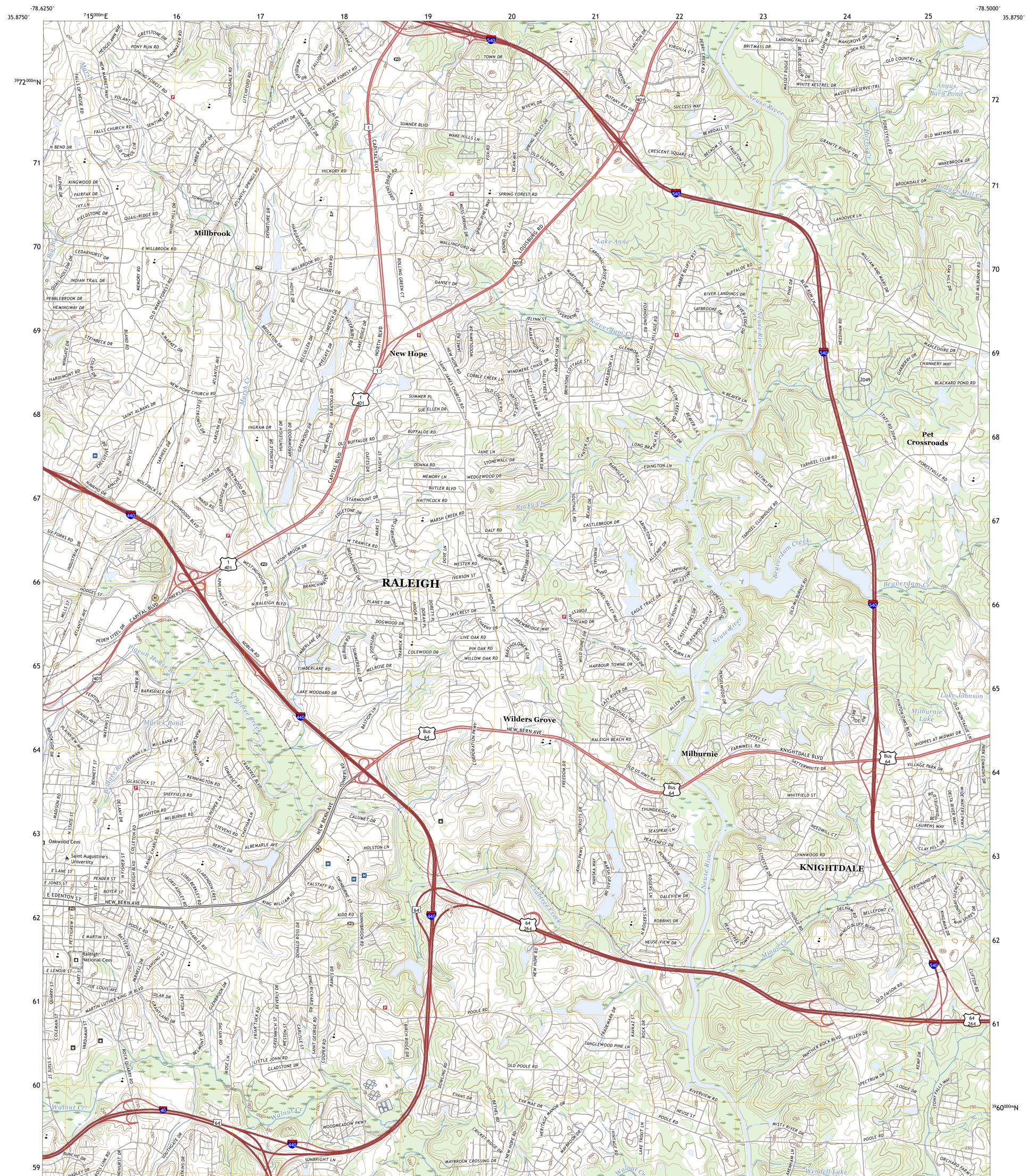
Science for a changing world

U.S. DEPARTMENT OF THE INTERIOR U.S. GEOLOGICAL SURVEY







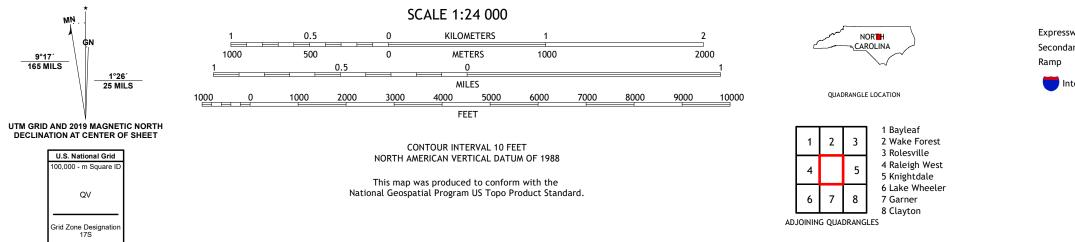


Produced by the United States Geological Survey North American Datum of 1983 (NAD83) World Geodetic System of 1984 (WGS84). Projection and 1 000-meter grid: Universal Transverse Mercator, Zone 17S This map is not a legal document. Boundaries may be generalized for this map scale. Private lands within government reservations may not be shown. Obtain permission before entering private lands.

......NAIP, July 2020 - July 2020 U.S. Census Bureau, 2016GNIS, 1980 - 2022 Imagery.... Roads..... Names.....National Hydrography Dataset, 2001 - 2018National Elevation Dataset, 2008Multiple sources; see metadata file 2013 - 2021 Hydrography..... Contours.. Boundaries.... ..FWS National Wetlands Inventory Not Available Wetlands...

MN

9°17′ 165 MILS





RALEIGH EAST, NC

2022

