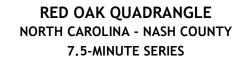
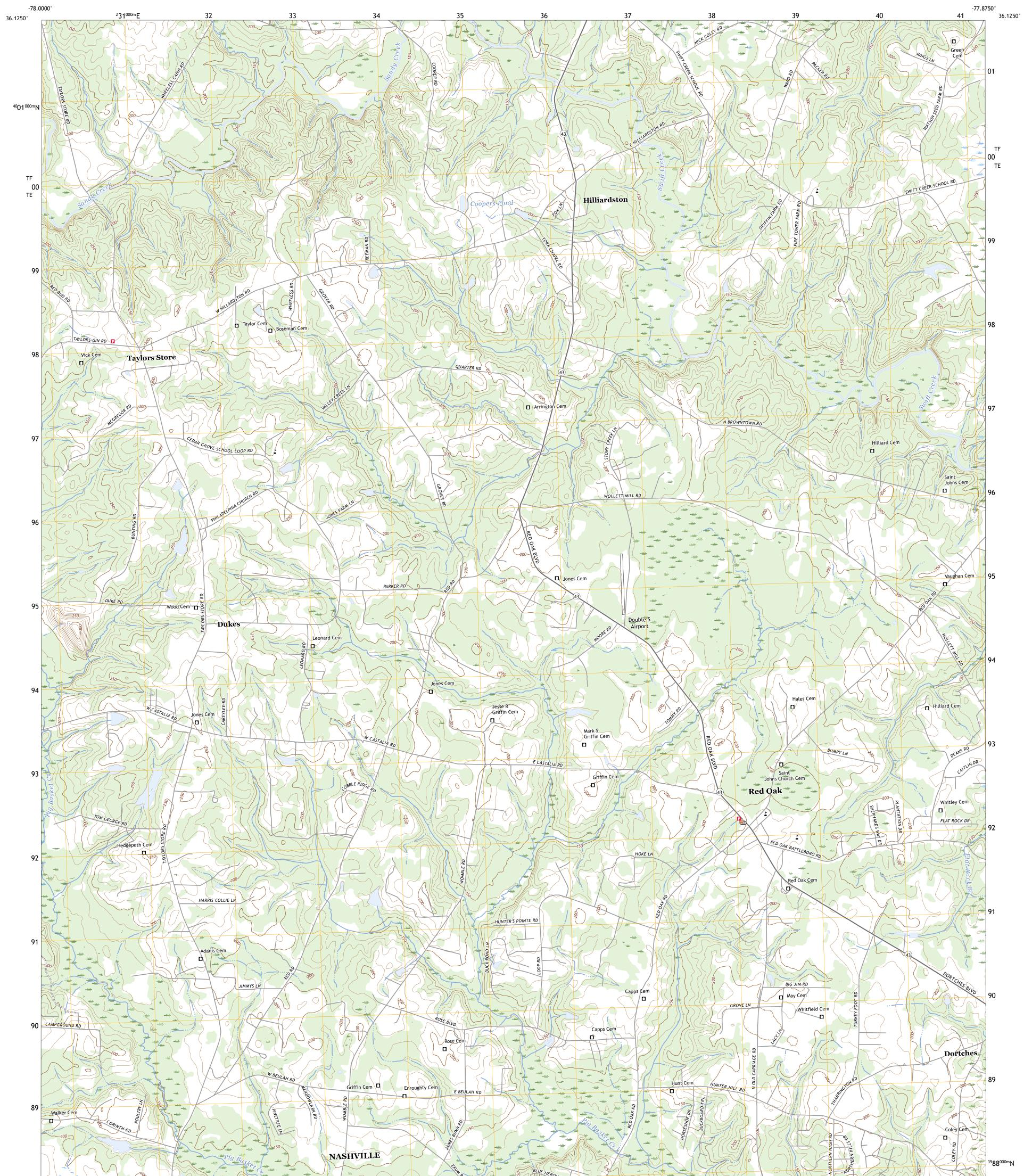


U.S. DEPARTMENT OF THE INTERIOR U.S. GEOLOGICAL SURVEY









Produced by the United States Geological Survey North American Datum of 1983 (NAD83) World Geodetic System of 1984 (WGS84). Projection and 1 000-meter grid:Universal Transverse Mercator, Zone 175\185 This map is not a legal document. Boundaries may be generalized for this map scale. Private lands within government reservations may not be shown. Obtain permission before entering private lands.

.....NAIP, September 2020 - September 2020 U.S. Census Bureau, 2016GNIS, 1980 - 2022National Hydrography Dataset, 2003 - 2018National Elevation Dataset, 2008Multiple sources; see metadata file 2019 - 2021 Imagery.... Roads..... Names..... Hydrography..... Contours.. Boundaries.... ..FWS National Wetlands Inventory Not Available Wetlands...

MN

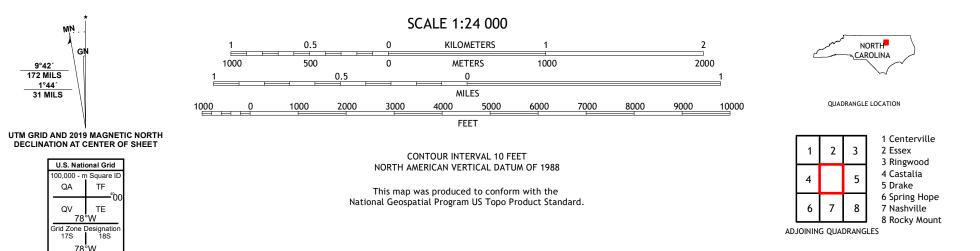
QA

QV_

Frid Zone D 17S

9°42′ 172 MILS

1°44′ 31 MILS





RED OAK, NC

2022

