

Produced by the United States Geological Survey


North American Datum of 1983 (NAD83)

World Geodetic System of 1984 (WGS84). Projection and
1 000-meter grid:Universal Transverse Mercator, Zone 17S

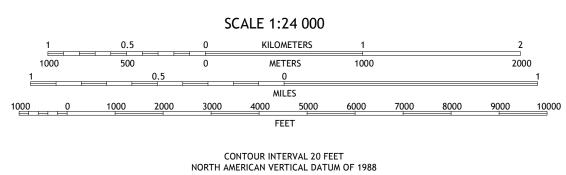
This map is not a legal document. Boundaries may be
generalized for this map scale. Private lands within government
reservations may not be shown. Obtain permission before
entering private lands.

Imagery..........NAIP, May 2016 - November 2016
Roads.........U.S. Census Bureau, 2016
Names..........GNIS, 1980 - 2018
Hydrography........National Hydrography Dataset, 1899 - 2018
Contours..........National Elevation Dataset, 2008
Boundaries.......Multiple sources; see metadata file 2017 - 2018

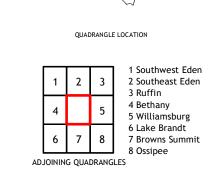
Wetlands......FWS National Wetlands Inventory 1982



Grid Zone Designation 17S



This map was produced to conform with the National Geospatial Program US Topo Product Standard, 2011. A metadata file associated with this product is draft version 0.6.18



NORTH CAROLINA

Secondary Hwy -

Interstate Route

Ramp