



34.7500°

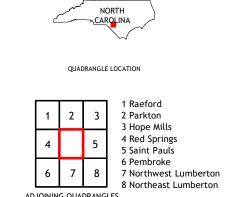
-79.1250°



Grid Zone Designation 17S



This map was produced to conform with the National Geospatial Program US Topo Product Standard.



ADJOINING QUADRANGLES



⁶83^{000m}E -79.0000° 34.7500°