



This map is not a legal document. Boundaries may be generalized for this map scale. Private lands within government reservations may not be shown. Obtain permission before ..FWS National Wetlands Inventory 1983 - 1994

Produced by the United States Geological Survey

North American Datum of 1983 (NAD83) World Geodetic System of 1984 (WGS84). Projection and 1 000-meter grid:Universal Transverse Mercator, Zone 17S


entering private lands.

Hydrography.....

Imagery.... Roads..... Names.....

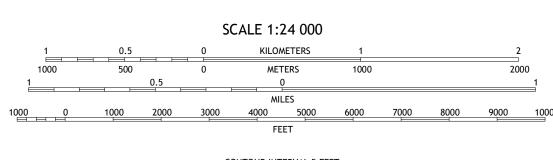
Boundaries....

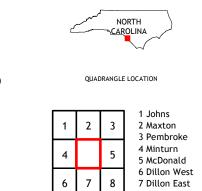
Wetlands...



PU

Grid Zone Designatio 17S





ADJOINING QUADRANGLES

8 Gaddysville

