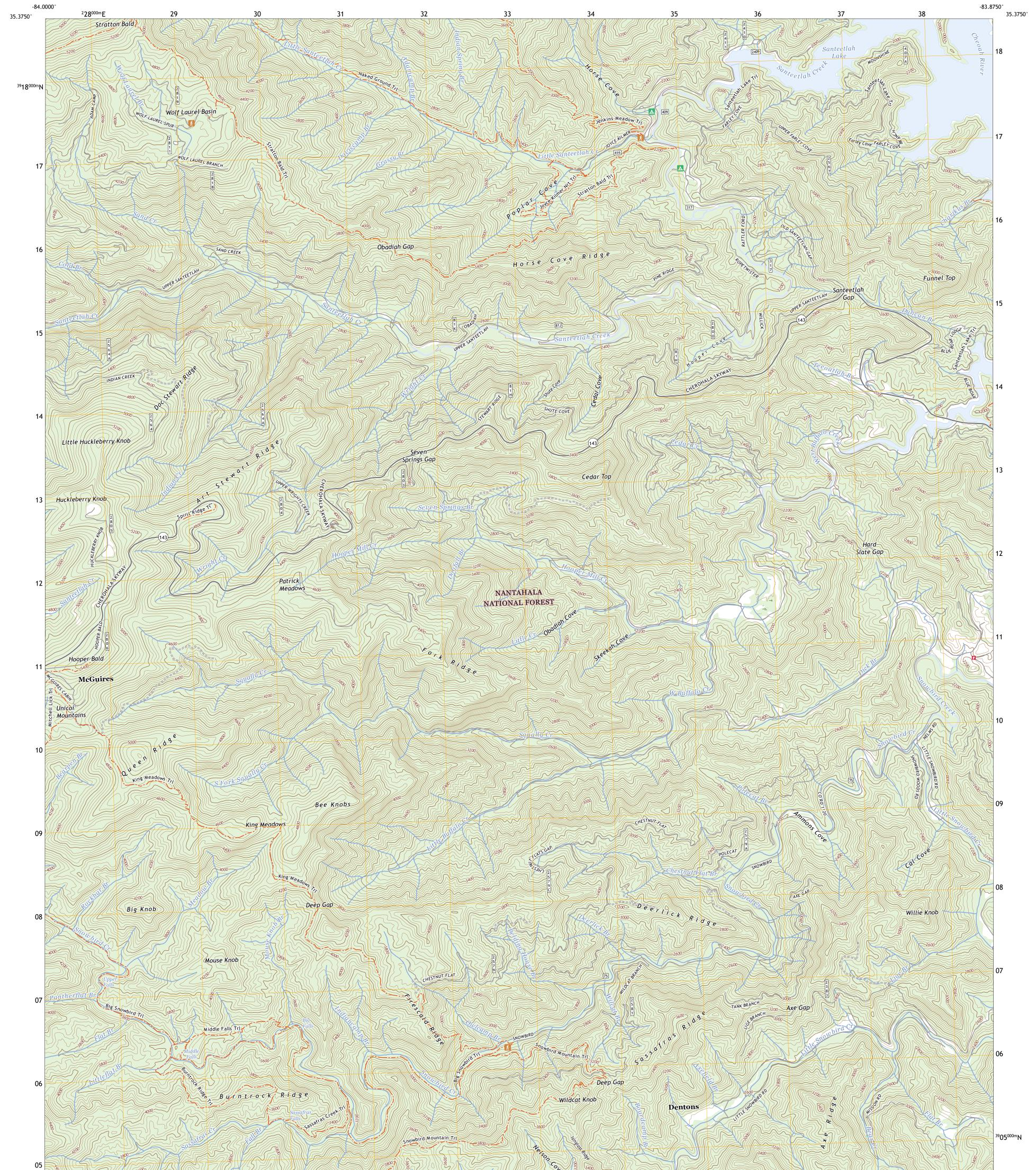


The National Map US Topo

USSI STRATE

SANTEETLAH CREEK QUADRANGLE NORTH CAROLINA - GRAHAM COUNTY 7.5-MINUTE SERIES





Produced by the United States Geological Survey North American Datum of 1983 (NAD83) World Geodetic System of 1984 (WGS84). Projection and 1 000-meter grid:Universal Transverse Mercator, Zone 165\175 This map is not a legal document. Boundaries may be generalized for this map scale. Private lands within government reservations may not be shown. Obtain permission before entering private lands.

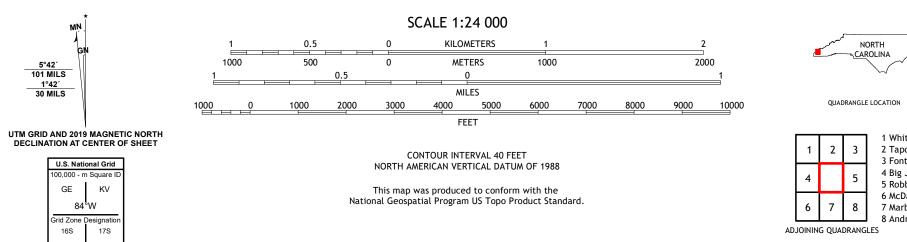
Wetlands.....FWS National Wetlands Inventory Not Available

MŅ

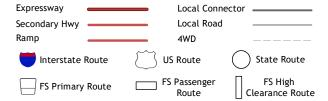
84°W

5°42′ 101 MILS

1°42′ 30 MILS







Check with local Forest Service unit for current travel conditions and restrictions.

1 Whiteoak Flats

3 Fontana Dam

4 Big Junction

5 Robbinsville

7 Marble

8 Andrews

6 McDaniel Bald

2 Tapoco

2 3

5

SANTEETLAH CREEK, NC

2022