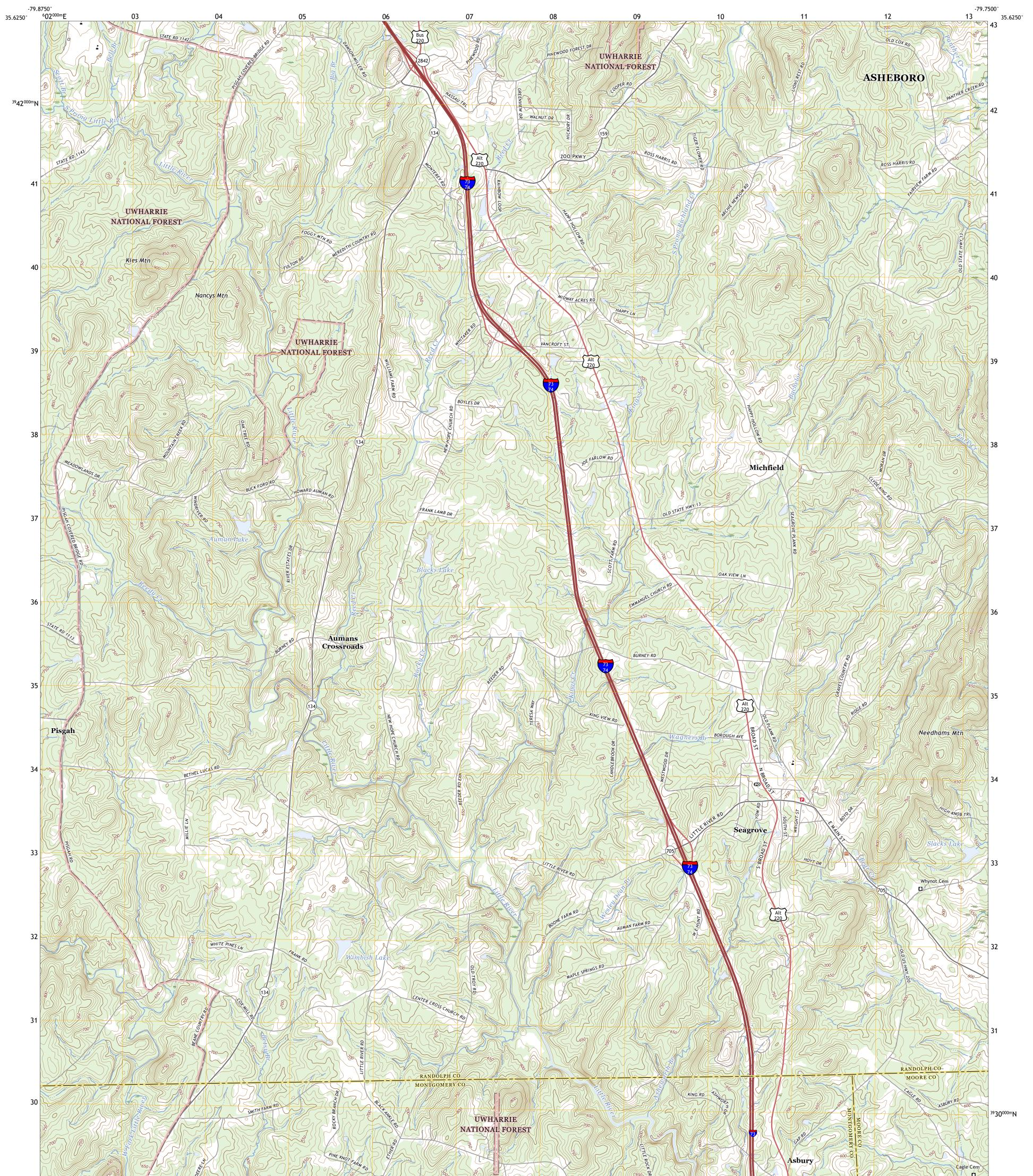


## U.S. DEPARTMENT OF THE INTERIOR U.S. GEOLOGICAL SURVEY



ULS STORES

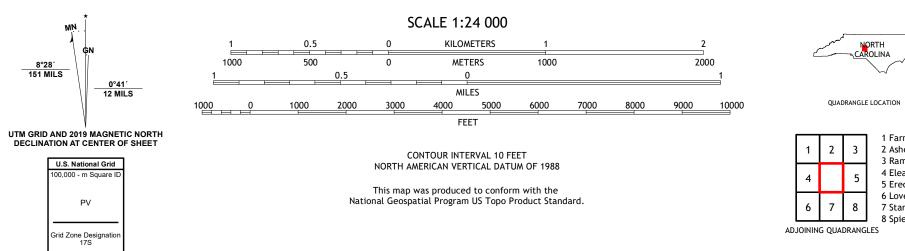
SEAGROVE QUADRANGLE NORTH CAROLINA 7.5-MINUTE SERIES



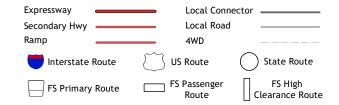


Produced by the United States Geological Survey North American Datum of 1983 (NAD83) World Geodetic System of 1984 (WGS84). Projection and 1 000-meter grid:Universal Transverse Mercator, Zone 175 This map is not a legal document. Boundaries may be generalized for this map scale. Private lands within government reservations may not be shown. Obtain permission before entering private lands.

Imagery......NAIP, May 2020 - May 2020 Roads.......U.S. Census Bureau, 2016 Roads within US Forest Service Lands.......FSTopo Data with limited Forest Service updates, 2012 Names......GNIS, 1980 - 2022 Hydrography.....National Hydrography Dataset, 2003 - 2018 Contours.....National Elevation Dataset, 2008 Boundaries.....Multiple sources; see metadata file 2017 - 2021 Wetlands......FWS National Wetlands Inventory Not Available



ROAD CLASSIFICATION



Check with local Forest Service unit for current travel conditions and restrictions.

1 Farmer

2 Asheboro

3 Ramseur 4 Eleazer 5 Erect

6 Lovejoy 7 Star

8 Spies



2022