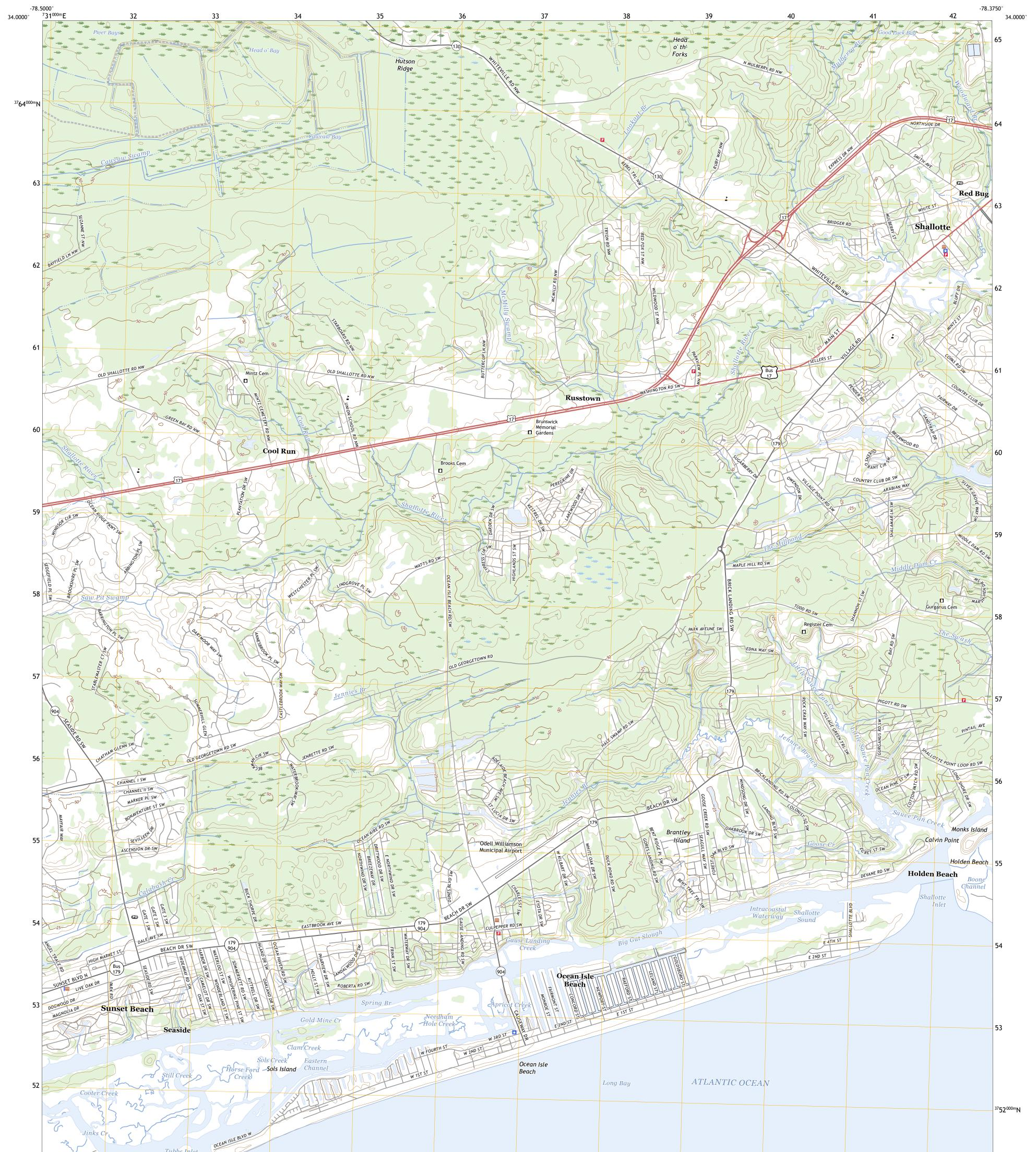



U.S. DEPARTMENT OF THE INTERIOR U.S. GEOLOGICAL SURVEY



SHALLOTTE QUADRANGLE NORTH CAROLINA - BRUNSWICK COUNTY 7.5-MINUTE SERIES



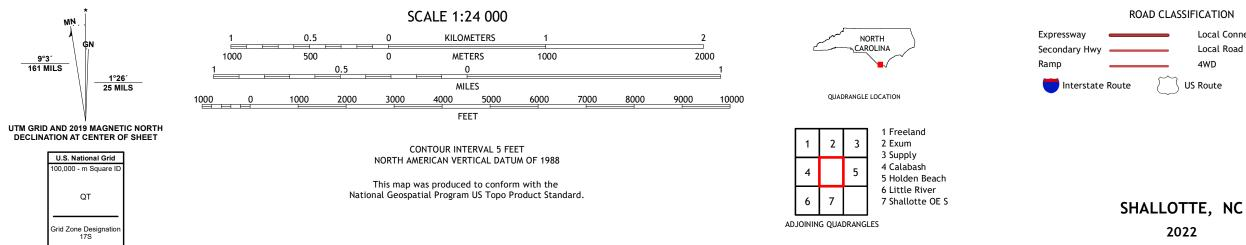


Produced by the United States Geological Survey North American Datum of 1983 (NAD83) World Geodetic System of 1984 (WGS84). Projection and 1 000-meter grid: Universal Transverse Mercator, Zone 17S This map is not a legal document. Boundaries may be generalized for this map scale. Private lands within government reservations may not be shown. Obtain permission before entering private lands.

......NAIP, June 2020 - September 2020 U.S. Census Bureau, 2016GNIS, 1980 - 2022 Imagery.... Roads..... Names.....National Hydrography Dataset, 2007 - 2018National Elevation Dataset, 2008Multiple sources; see metadata file 2019 - 2021 Hydrography..... Contours.. Boundaries.... ..FWS National Wetlands Inventory Not Available Wetlands...

MN

9°3′ 161 MILS



ROAD CLASSIFICATION Local Connector ____ Local Road Secondary Hwy 🗕 _____ 4WD US Route State Route lnterstate Route

2022