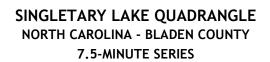
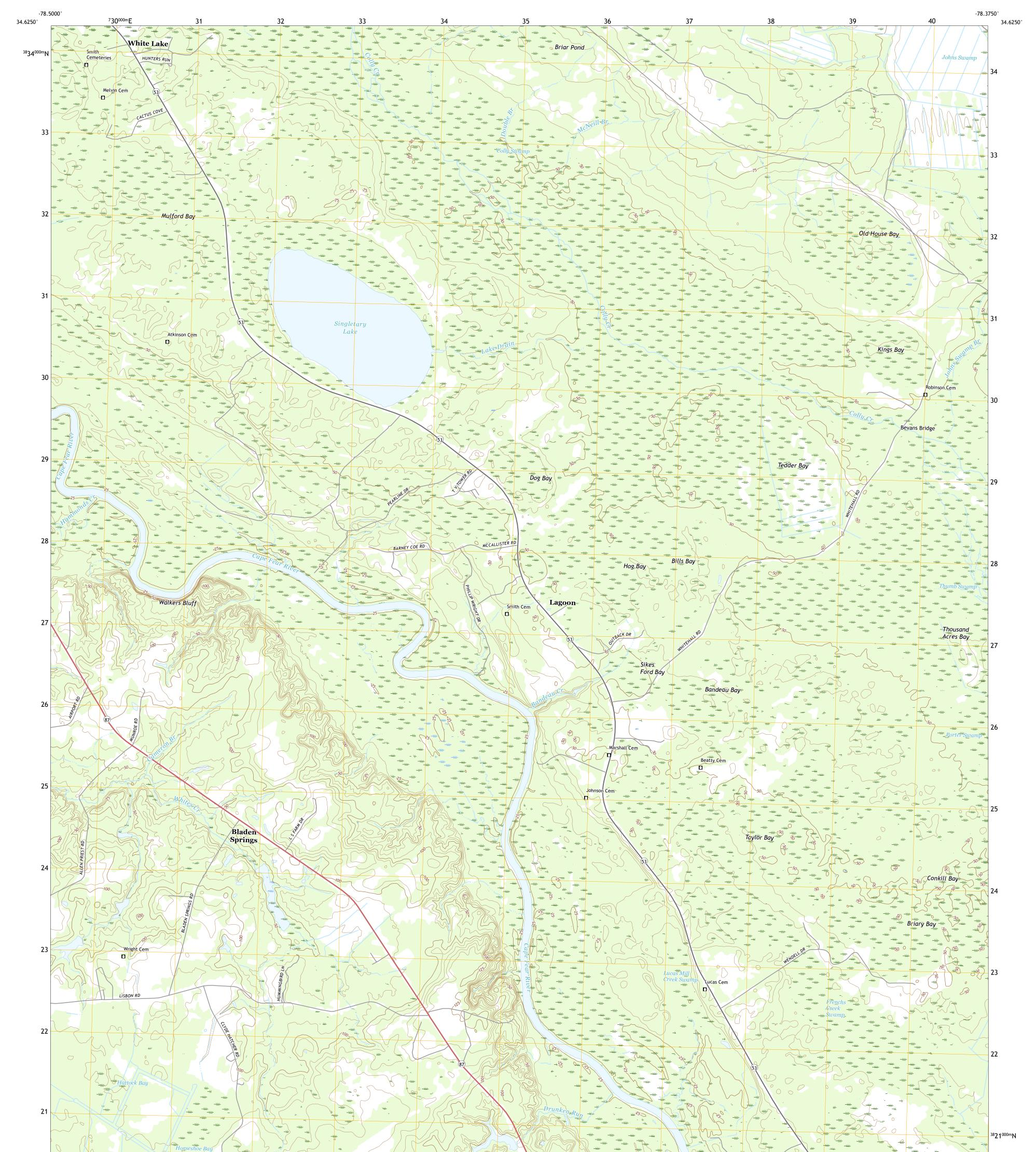


U.S. DEPARTMENT OF THE INTERIOR U.S. GEOLOGICAL SURVEY



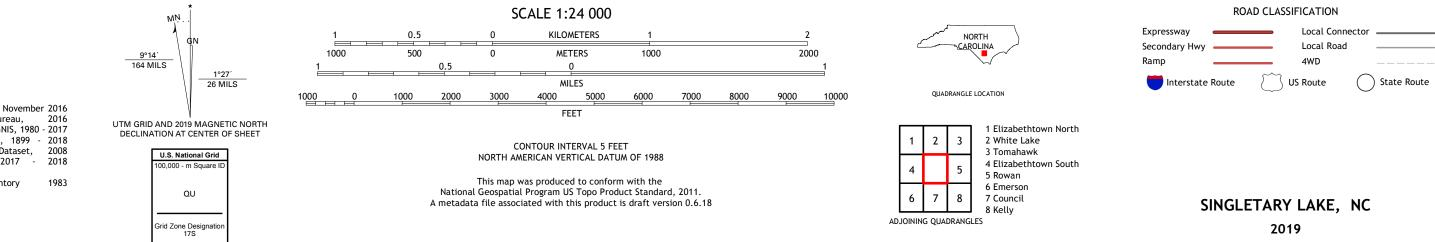






Produced by the United States Geological Survey North American Datum of 1983 (NAD83) World Geodetic System of 1984 (WGS84). Projection and 1 000-meter grid:Universal Transverse Mercator, Zone 17S This map is not a legal document. Boundaries may be generalized for this map scale. Private lands within government reservations may not be shown. Obtain permission before entering private lands.

Imagery.NAIP, June 2016 - November 2016Roads.U.S. Census Bureau, 2016Names.GNIS, 1980 - 2017Hydrography.National Hydrography Dataset, 1899 - 2018Contours.Multiple sources; see metadata file 2017 - 2018Wetlands.FWS National Wetlands Inventory 1983



NSN. 7 6 4 3 0 1 6 3 7 9 2 2 3 NGA REF NO. US GS X 2 4 K 4 1 4 7 6