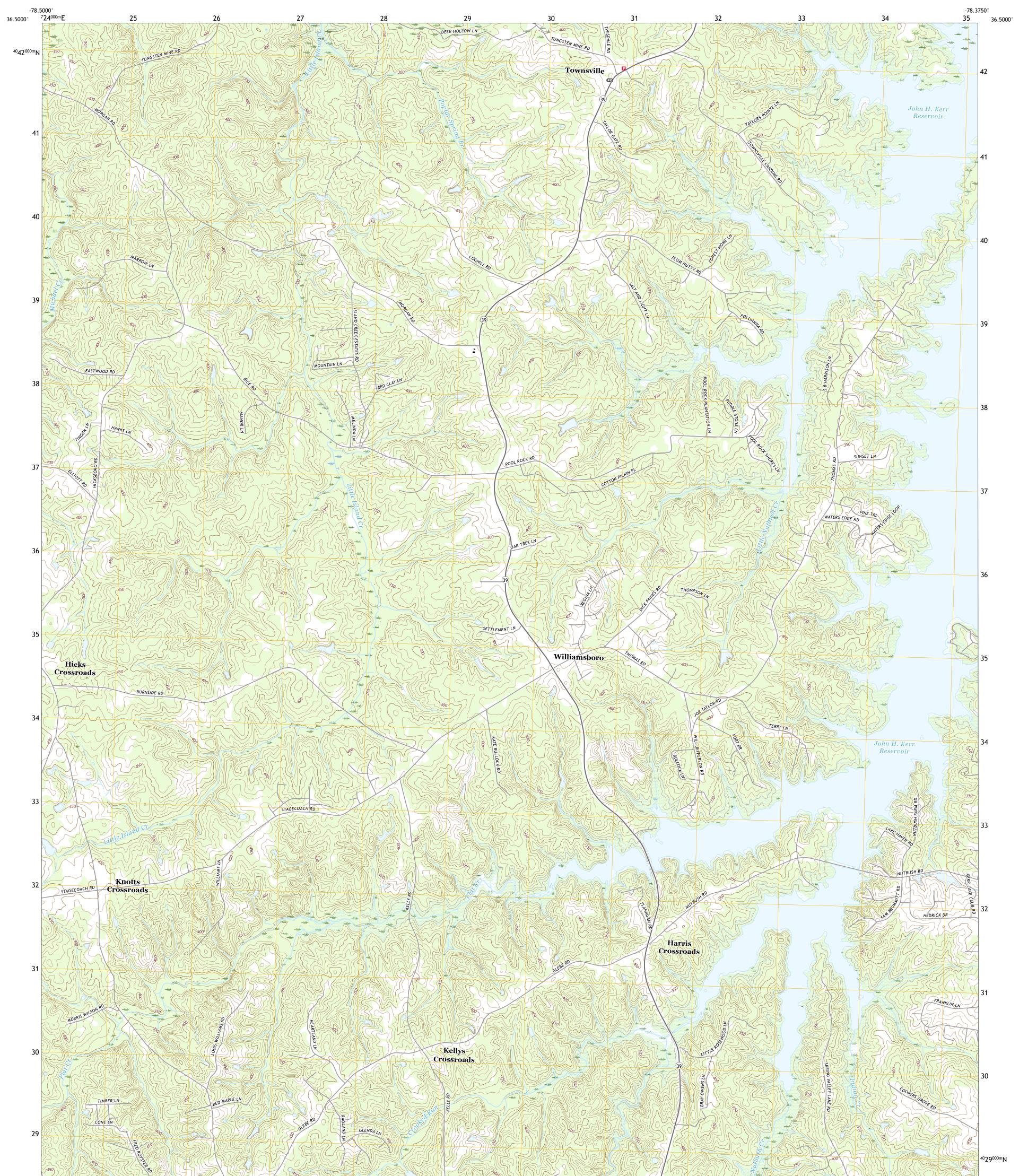



U.S. DEPARTMENT OF THE INTERIOR U.S. GEOLOGICAL SURVEY




TOWNSVILLE QUADRANGLE NORTH CAROLINA - VANCE COUNTY 7.5-MINUTE SERIES





Produced by the United States Geological Survey North American Datum of 1983 (NAD83) World Geodetic System of 1984 (WGS84). Projection and 1 000-meter grid:Universal Transverse Mercator, Zone 175 This map is not a legal document. Boundaries may be generalized for this map scale. Private lands within government reservations may not be shown. Obtain permission before entering private lands.

......NAIP, May 2016 - November 2016 U.S. Census Bureau, 2016GNIS, 1980 - 2018National Hydrography Dataset, 1899 - 2018National Elevation Dataset, 2008Multiple sources; see metadata file 2017 - 2018 Imagery.... Roads..... Names..... Hydrography..... Contours.... Boundaries... ..FWS Wetlands 1983 Wetlands... National Inventory



NSN. 7 6 4 3 0 1 6 3 7 9 2 9 1 NGA REF NO. US GS X 2 4 K 4 5 5 1 2

State Route