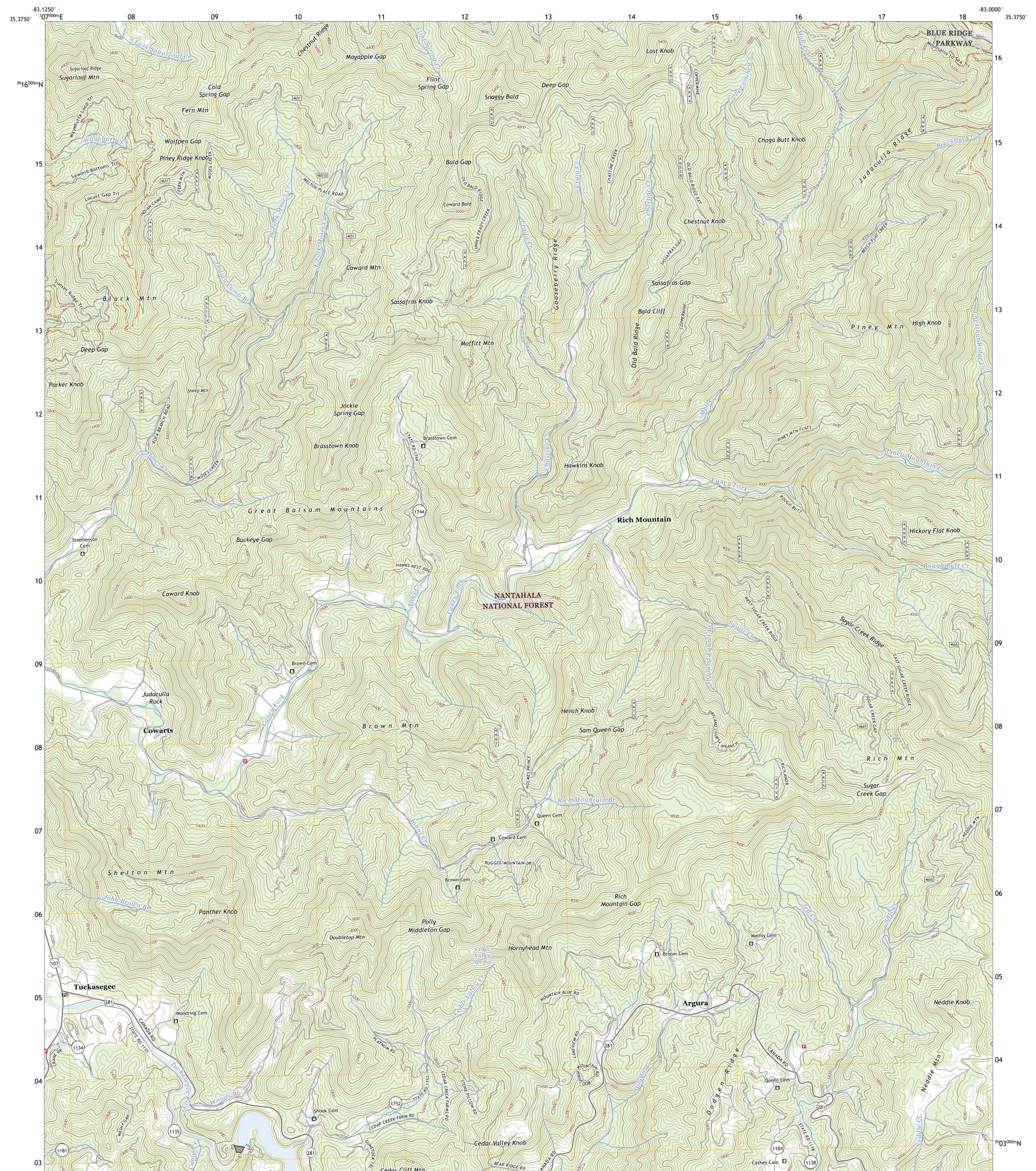




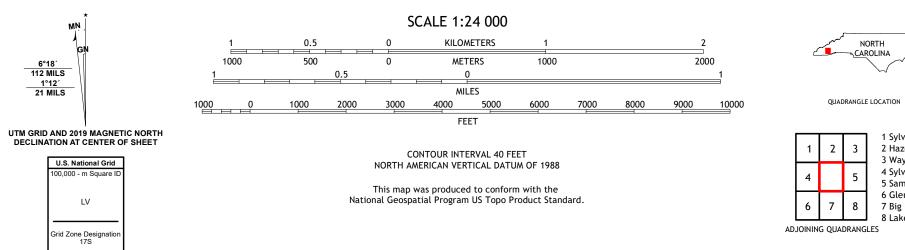
TUCKASEGEE QUADRANGLE NORTH CAROLINA 7.5-MINUTE SERIES



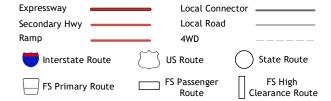


Produced by the United States Geological Survey North American Datum of 1983 (NAD83) World Geodetic System of 1984 (WGS84). Projection and 1 000-meter grid: Universal Transverse Mercator, Zone 17S This map is not a legal document. Boundaries may be generalized for this map scale. Private lands within government reservations may not be shown. Obtain permission before entering private lands.

Imagery.....NAIP, October 2020 - October 2020 Roads.....U.S. Census Bureau, 2016 - 2016 Roads within US Forest Service Lands......FSTopo Data Names..... Hydrography... Contours..... Boundaries... Wetlands......FWS National Wetlands Inventory Not Available







Check with local Forest Service unit for current travel conditions and restrictions.

1 Sylva North

2 Hazelwood

3 Waynesville

4 Sylva South

8 Lake Toxaway

5 Sam Knob 6 Glenville

7 Big Ridge



## 2022