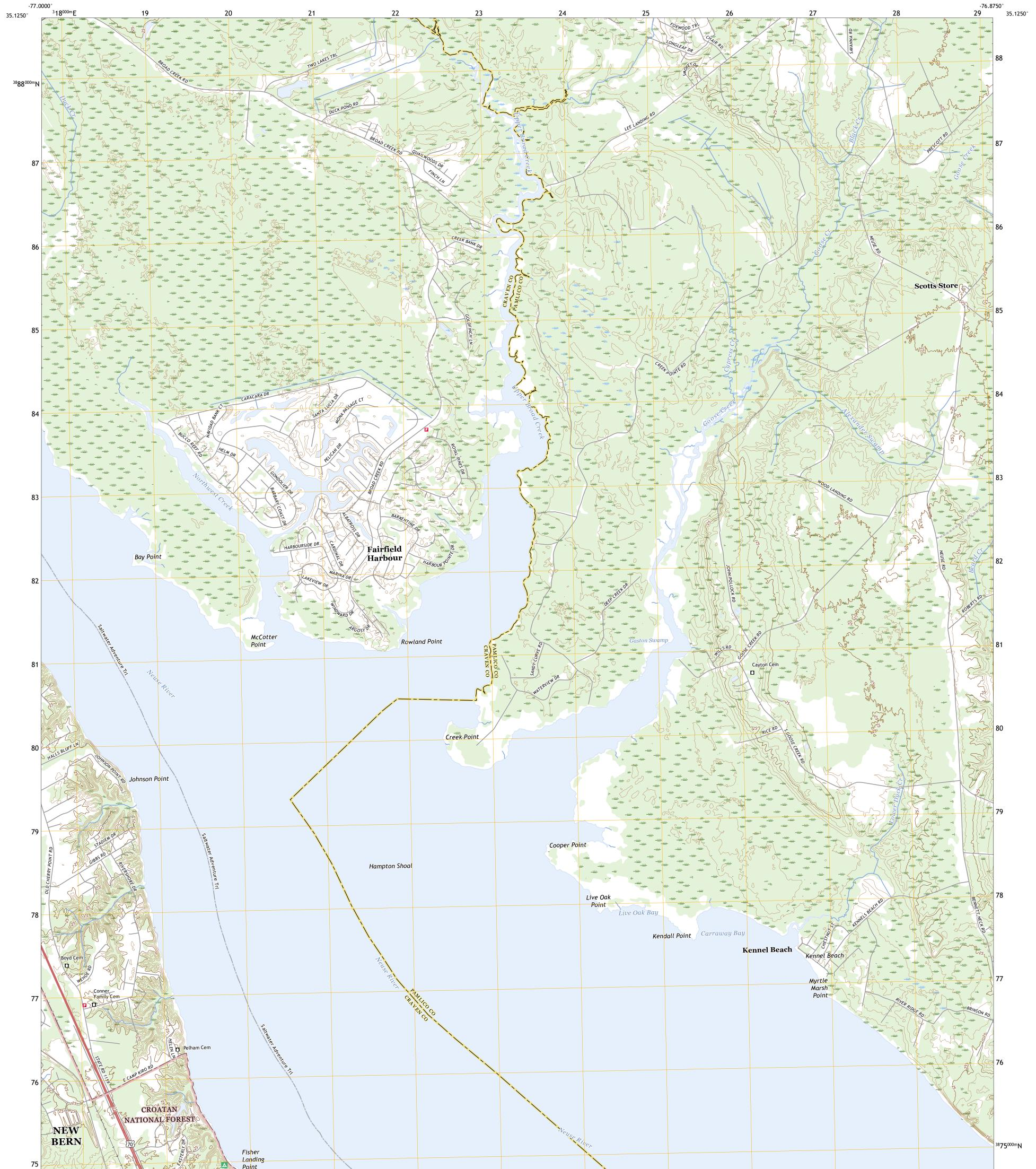


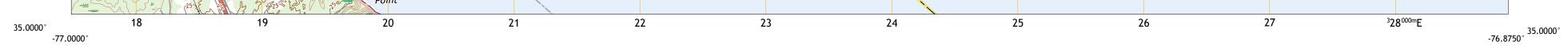
## U.S. DEPARTMENT OF THE INTERIOR U.S. GEOLOGICAL SURVEY



USEST SEPARCE USEST SEPARCE

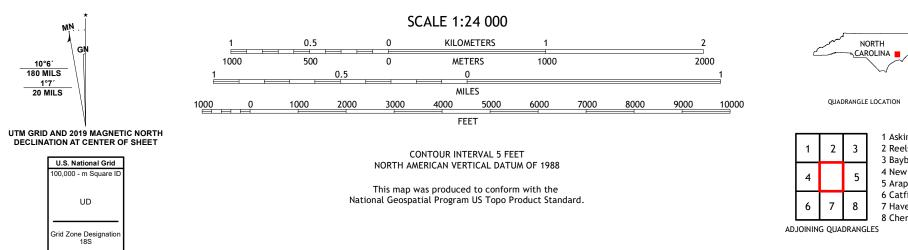
UPPER BROAD CREEK QUADRANGLE NORTH CAROLINA 7.5-MINUTE SERIES

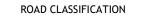


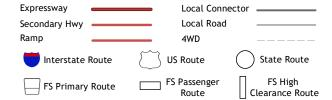


Produced by the United States Geological Survey North American Datum of 1983 (NAD83) World Geodetic System of 1984 (WGS84). Projection and 1 000-meter grid:Universal Transverse Mercator, Zone 185 This map is not a legal document. Boundaries may be generalized for this map scale. Private lands within government reservations may not be shown. Obtain permission before entering private lands.

Imagery.....NAIP, October 2020 - October 2020 Roads.....U.S. Census Bureau, 2016 Roads within US Forest Service Lands.......FSTopo Data Names..... Hydrography.... Contours..... Boundaries.... Wetlands......FWS National Wetlands Inventory Not Available







Check with local Forest Service unit for current travel conditions and restrictions.

1 Askin

2 Reelsboro

3 Bayboro

4 New Bern

5 Arapahoe

6 Catfish Lake 7 Havelock

8 Cherry Point



