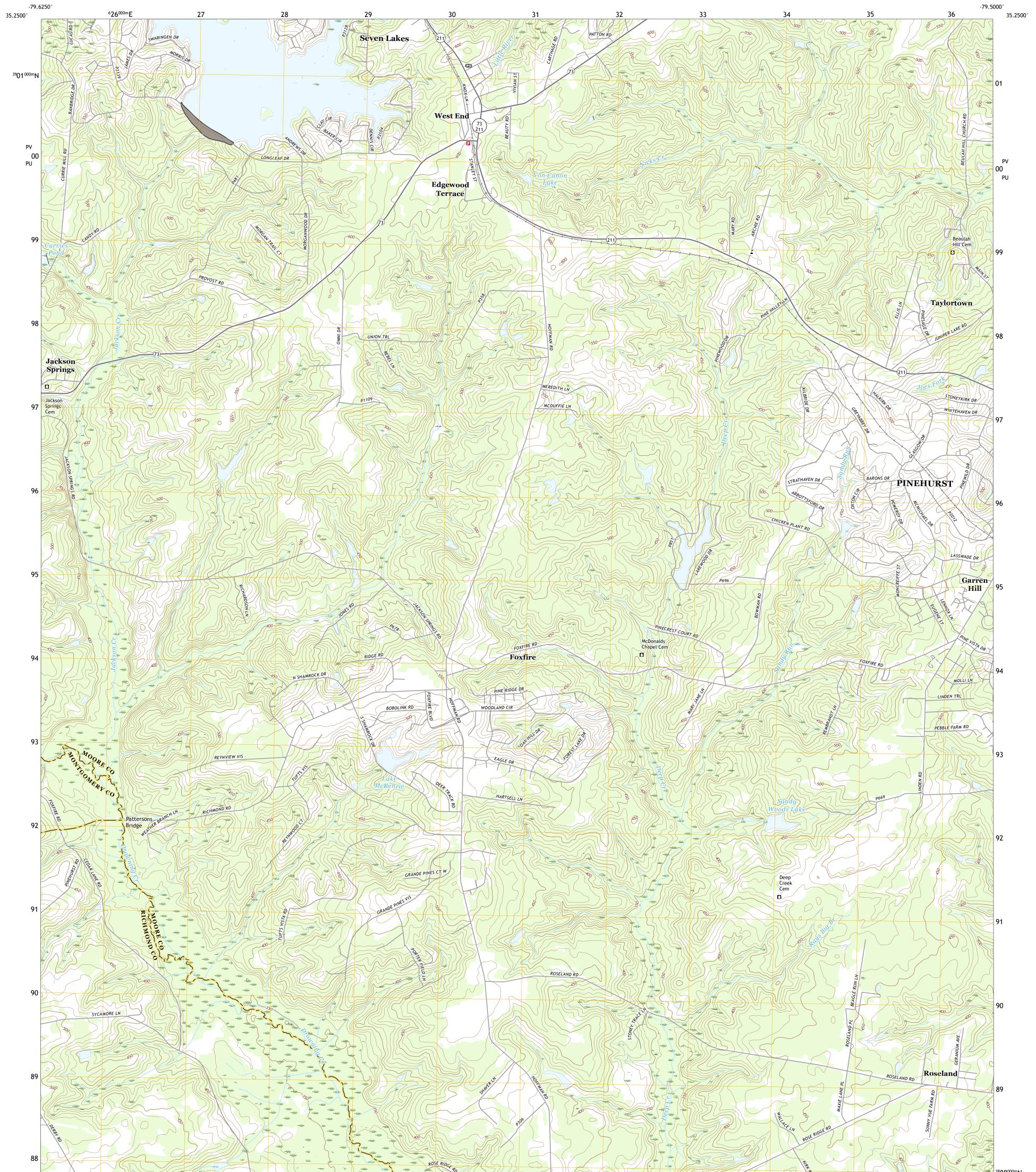
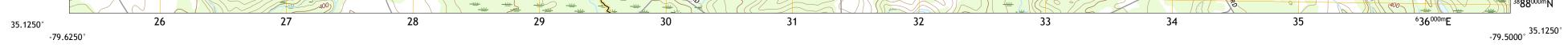


## U.S. DEPARTMENT OF THE INTERIOR U.S. GEOLOGICAL SURVEY




WEST END QUADRANGLE NORTH CAROLINA 7.5-MINUTE SERIES





Produced by the United States Geological Survey North American Datum of 1983 (NAD83) World Geodetic System of 1984 (WGS84). Projection and 1 000-meter grid:Universal Transverse Mercator, Zone 175 This map is not a legal document. Boundaries may be generalized for this map scale. Private lands within government reservations may not be shown. Obtain permission before entering private lands.

.....NAIP, June 2016 - November 2016 U.S. Census Bureau, 2016 .....GNIS, 1980 - 2019 .....National Hydrography Dataset, 2005 - 2018 .....National Elevation Dataset, 2008 .....Multiple sources; see metadata file 2017 - 2018 Imagery.... Roads..... Names..... Hydrography..... Contours.. Boundaries... ..FWS Wetlands 1983 Wetlands... National Inventory



## NSN. 7 6 4 3 0 1 6 3 7 9 3 4 6 NGA REF NO. US GS X 2 4 K 4 8 1 7 7

\_\_\_\_