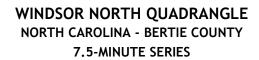
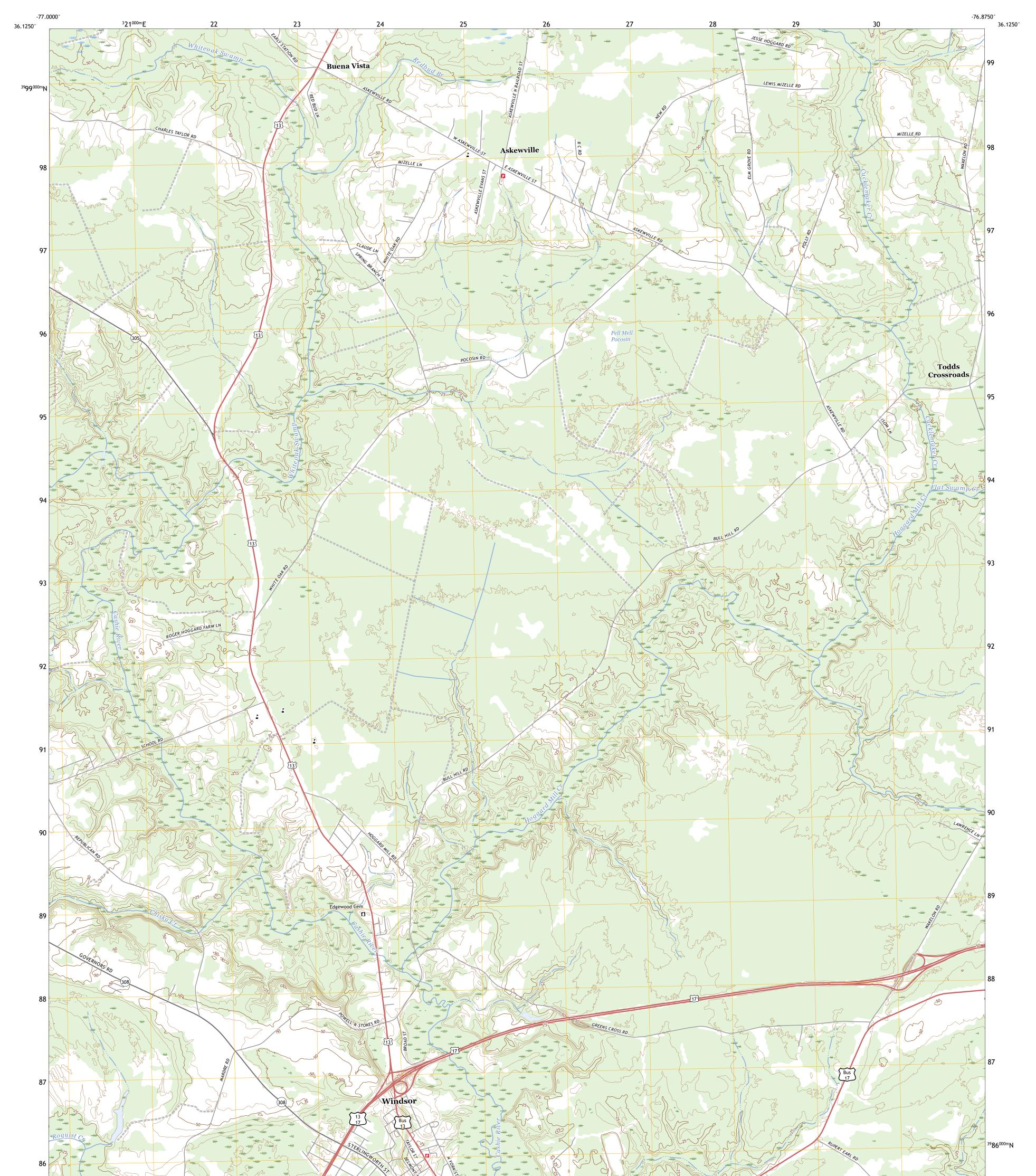


U.S. DEPARTMENT OF THE INTERIOR U.S. GEOLOGICAL SURVEY









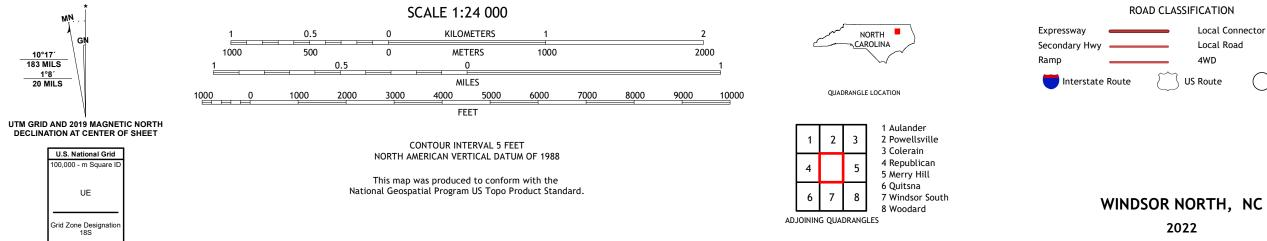
Produced by the United States Geological Survey North American Datum of 1983 (NAD83) World Geodetic System of 1984 (WGS84). Projection and 1 000-meter grid:Universal Transverse Mercator, Zone 185 This map is not a legal document. Boundaries may be generalized for this map scale. Private lands within government reservations may not be shown. Obtain permission before entering private lands.

.....NAIP, September 2020 - September 2020 U.S. Census Bureau, 2016GNIS, 1980 - 2022National Hydrography Dataset, 2007 - 2018National Elevation Dataset, 2015Multiple sources; see metadata file 2019 - 2021 Imagery..... Roads..... Names..... Hydrography..... Contours.... Boundaries.... Wetlands.... ..FWS National Wetlands Inventory Not Available

MN

10°17′ 183 MILS

1°8′ 20 MILS



ROAD CLASSIFICATION Local Connector Local Road _____ ____ 4WD _____ US Route State Route Interstate Route

2022

