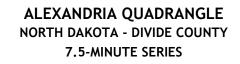
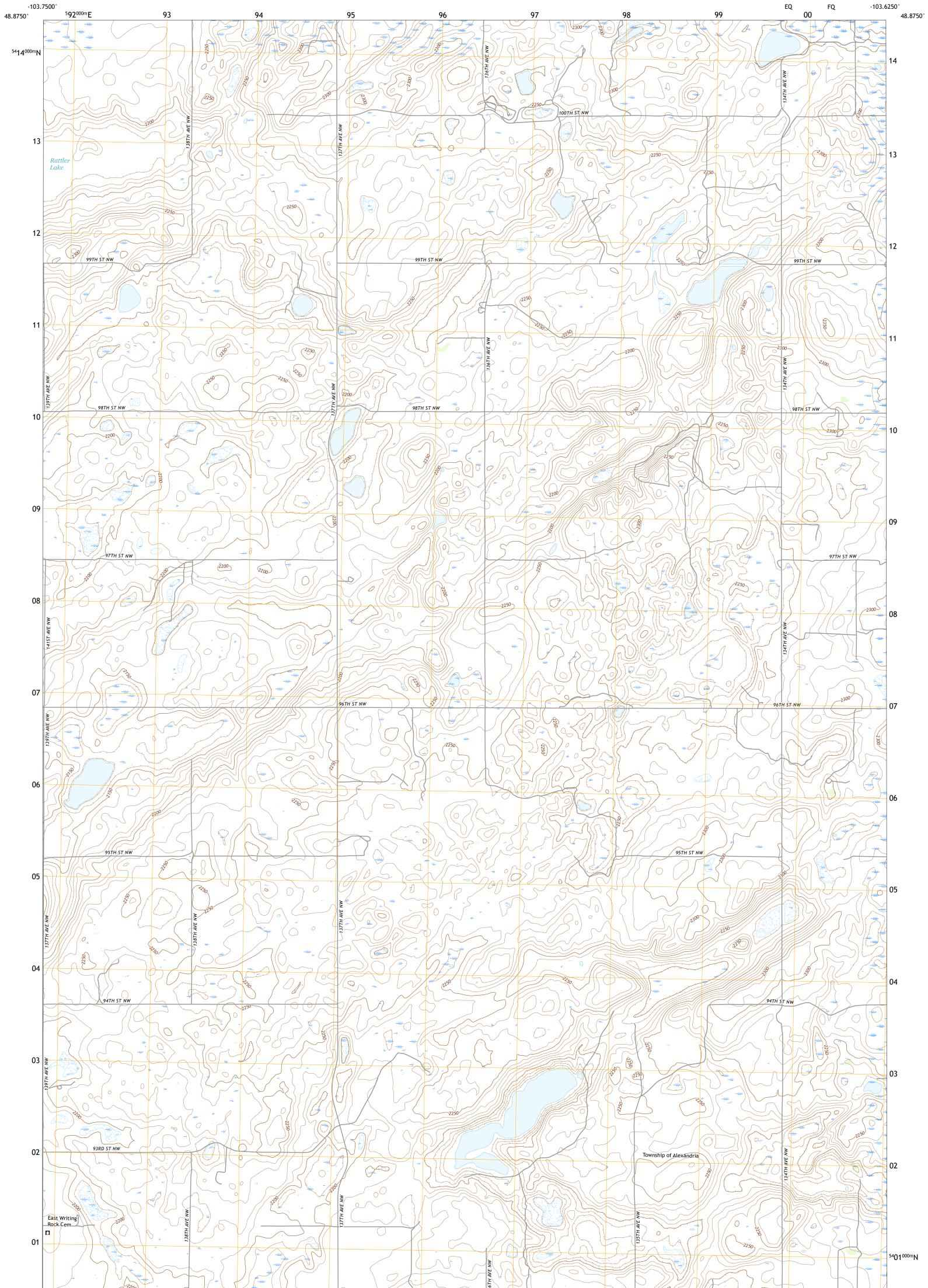


U.S. GEOLOGICAL SURVEY



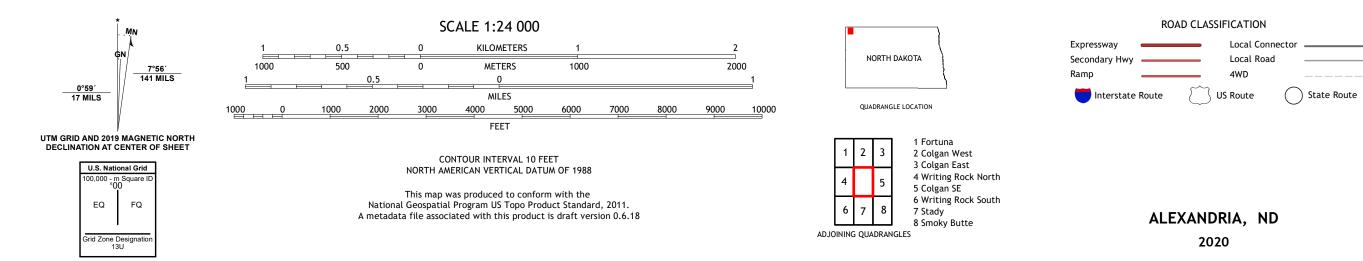






Produced by the United States Geological Survey North American Datum of 1983 (NAD83) World Geodetic System of 1984 (WGS84). Projection and 1 000-meter grid:Universal Transverse Mercator, Zone 13U This map is not a legal document. Boundaries may be generalized for this map scale. Private lands within government reservations may not be shown. Obtain permission before entering private lands.

Imagery......NAIP, July 2016 - September 2016 Roads.......NAIP, July 2016 - September 2016 Names.......GNIS, 1992 - 2019 Hydrography......GNIS, 1992 - 2019 Contours.....National Hydrography Dataset, 1899 - 2019 Contours.....National Elevation Dataset, 2008 Boundaries.....Multiple sources; see metadata file 2018 - 2019 Public Land Survey System......BLM, 2018 Wetlands......BLM, 2018



NSN. 7643016379389 NGA REF NO. US GS X 24 K 510