




Produced by the United States Geological Survey

generalized for this map scale. Private lands within government reservations may not be shown. Obtain permission before

North American Datum of 1983 (NAD83) World Geodetic System of 1984 (WGS84). Projection and 1 000-meter grid:Universal Transverse Mercator, Zone 14T

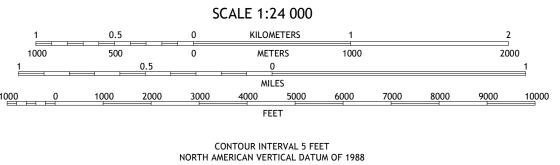
This map is not a legal document. Boundaries may be

entering private lands.

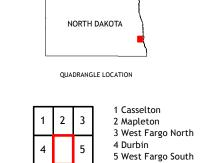


PS

Grid Zone Designation 14T



This map was produced to conform with the National Geospatial Program US Topo Product Standard, 2011. A metadata file associated with this product is draft version 0.6.18



ADJOINING QUADRANGLES

6 Leonard

7 Kindred

8 Norman

Secondary Hwy -

ROAD CLASSIFICATION

Local Connector —

State Route

Local Road

4WD