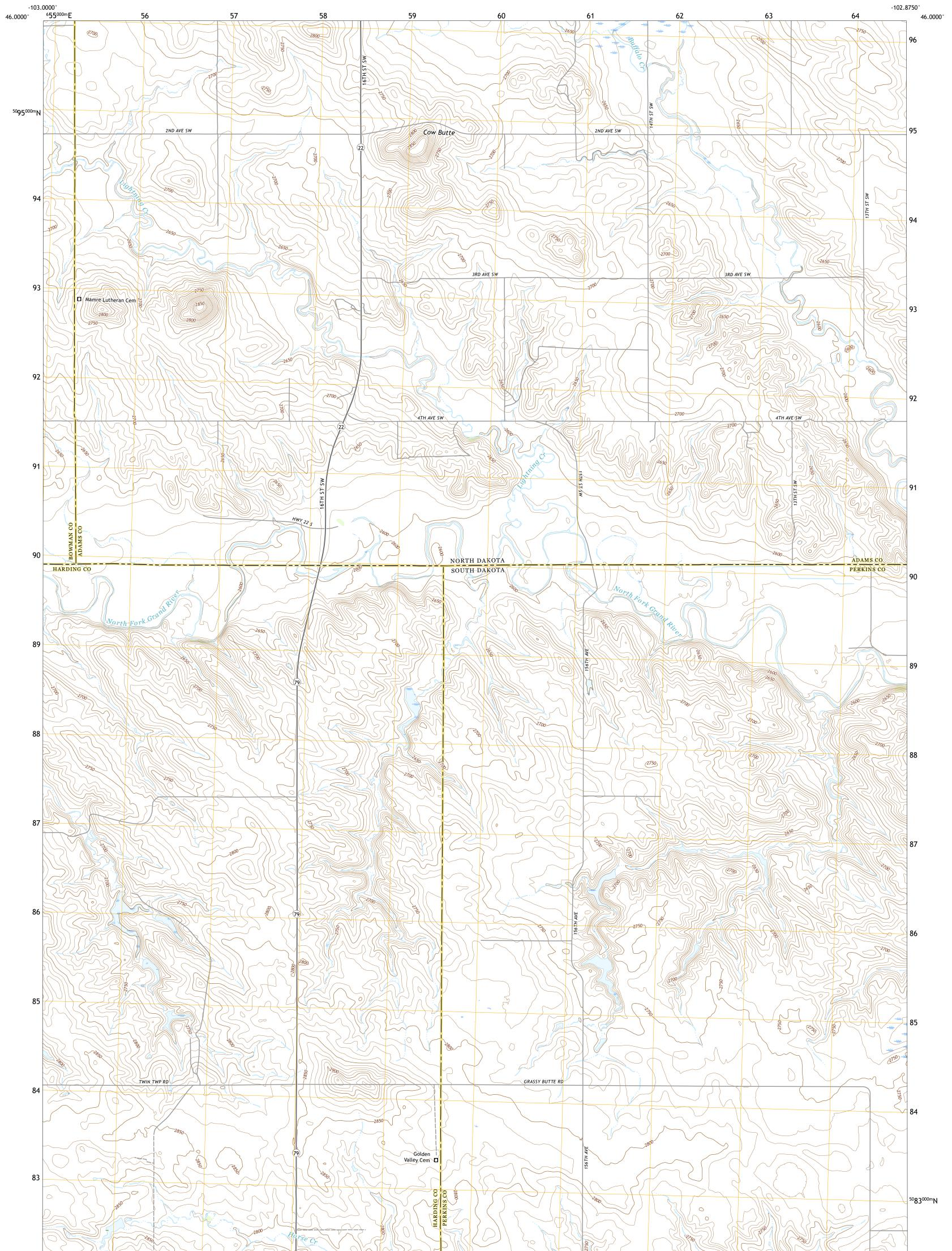





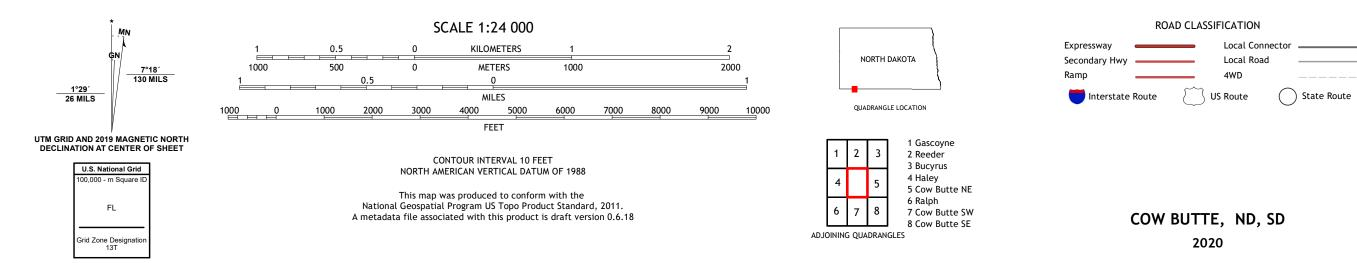
COW BUTTE QUADRANGLE NORTH DAKOTA - SOUTH DAKOTA 7.5-MINUTE SERIES





Produced by the United States Geological Survey North American Datum of 1983 (NAD83) World Geodetic System of 1984 (WGS84). Projection and 1 000-meter grid:Universal Transverse Mercator, Zone 13T This map is not a legal document. Boundaries may be generalized for this map scale. Private lands within government reservations may not be shown. Obtain permission before entering private lands.

Imagery......NAIP, June 2016 - October 2016 Roads......U.S. Census Bureau, 2016 - 2017 Names......GNIS, 1980 - 2017 Hydrography......GNIS, 1980 - 2017 Contours.....National Hydrography Dataset, 2004 - 2019 Contours.....National Elevation Dataset, 2009 - 2019 Boundaries......Multiple sources; see metadata file 2018 - 2019 Public Land Survey System.......BLM, 2017 - 2018 Wetlands.....FWS National Wetlands Inventory 1983 - 1985



NSN. 7 6 4 3 0 1 6 3 7 9 6 7 5 NGA REF NO. US GS X 2 4 K 1 0 4 1 0