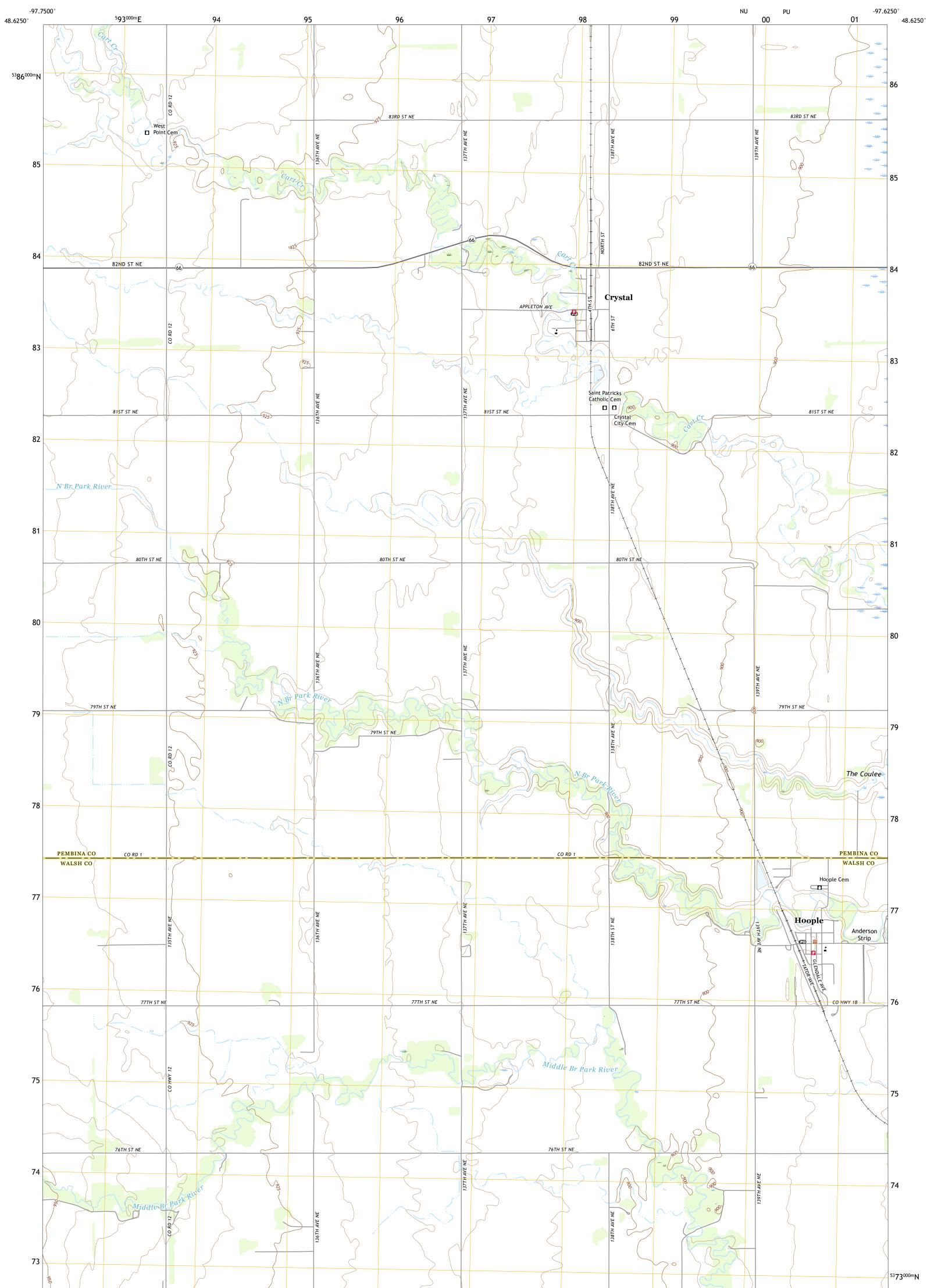
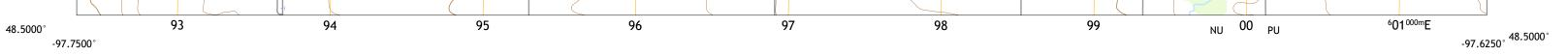




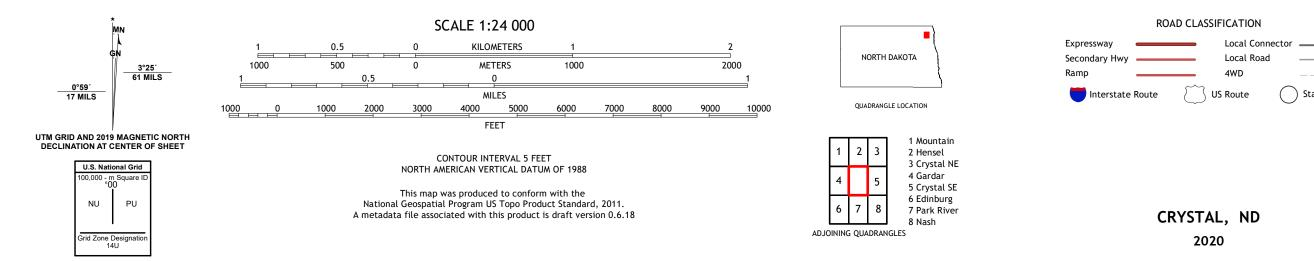
CRYSTAL QUADRANGLE NORTH DAKOTA 7.5-MINUTE SERIES





Produced by the United States Geological Survey North American Datum of 1983 (NAD83) World Geodetic System of 1984 (WGS84). Projection and 1 000-meter grid:Universal Transverse Mercator, Zone 14U This map is not a legal document. Boundaries may be generalized for this map scale. Private lands within government reservations may not be shown. Obtain permission before entering private lands.

Imagery......NAIP, August 2016 - September 2016Roads......NAIP, August 2016 - September 2016Names......GNIS, 1980 - 2020Hydrography.....National Hydrography Dataset, 2006 - 2018Contours.....National Elevation Dataset, 2011Boundaries.....Multiple sources; see metadata file 2018 - 2019Public Land Survey System......BLM, 2018Wetlands.....FWS National Wetlands Inventory 1979



NSN. 7643016379693 NGA REF NO. USGSX24K10919

State Route