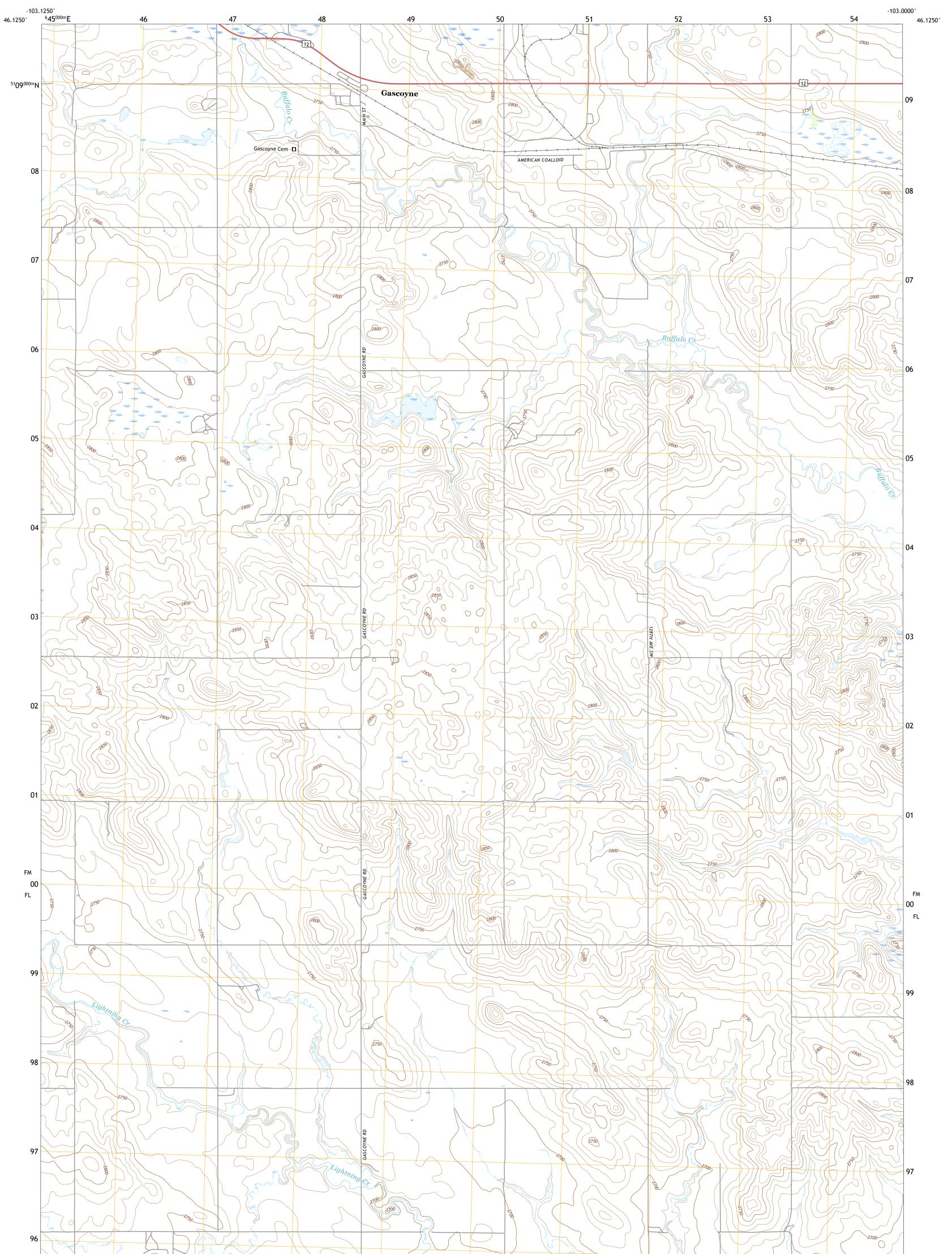



## U.S. DEPARTMENT OF THE INTERIOR U.S. GEOLOGICAL SURVEY



## GASCOYNE QUADRANGLE NORTH DAKOTA - BOWMAN COUNTY 7.5-MINUTE SERIES





Produced by the United States Geological Survey North American Datum of 1983 (NAD83) World Geodetic System of 1984 (WGS84). Projection and 1 000-meter grid:Universal Transverse Mercator, Zone 13T This map is not a legal document. Boundaries may be generalized for this map scale. Private lands within government reservations may not be shown. Obtain permission before entering private lands.

 Imagery......NAIP, September 2015 - December 2015

 Roads......NAIP, September 2015 - December 2015

 Roads.......Naional
 U.S. Census

 Bureau,
 2016

 Names..........GNIS,
 2017

 Hydrography......National
 Hydrography

 Dataset,
 2009

 Boundaries......National
 Elevation

 Dataset,
 2009


 Boundaries.......BLM,
 2016

 Public
 Land
 Survey

 System........BLM,
 2016

 Wetlands.......FWS
 National
 Wetlands

 National
 Wetlands
 1983



\_\_\_\_