
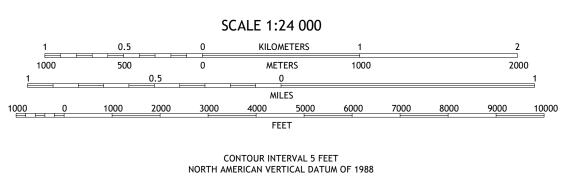


National

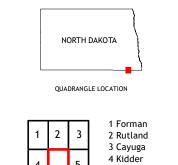
Wetlands



Grid Zone Designati 14T



This map was produced to conform with the National Geospatial Program US Topo Product Standard, 2011. A metadata file associated with this product is draft version 0.6.18



ADJOINING QUADRANGLES

5 Marlow

8 Hillhead

6 Britton East 7 Kidder SE

