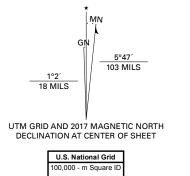


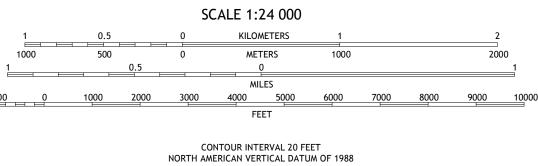
NSN. 7643016379987

Produced by the United States Geological Survey

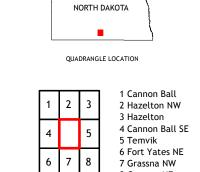


LS

Grid Zone Designation



This map was produced to conform with the National Geospatial Program US Topo Product Standard, 2011. A metadata file associated with this product is draft version 0.6.18



ADJOINING QUADRANGLES

8 Grassna NE

Secondary Hwy -

Interstate Route

Ramp