


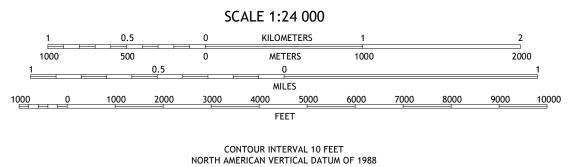
entering private lands.

Imagery..... Roads...... Names.....

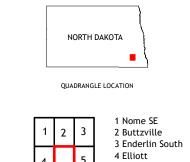


NS

Grid Zone Designati 14T



This map was produced to conform with the National Geospatial Program US Topo Product Standard, 2011. A metadata file associated with this product is draft version 0.6.18



ADJOINING QUADRANGLES

5 Lisbon NE

6 Elliott SE

8 Lisbon SE

7 Lisbon SW

