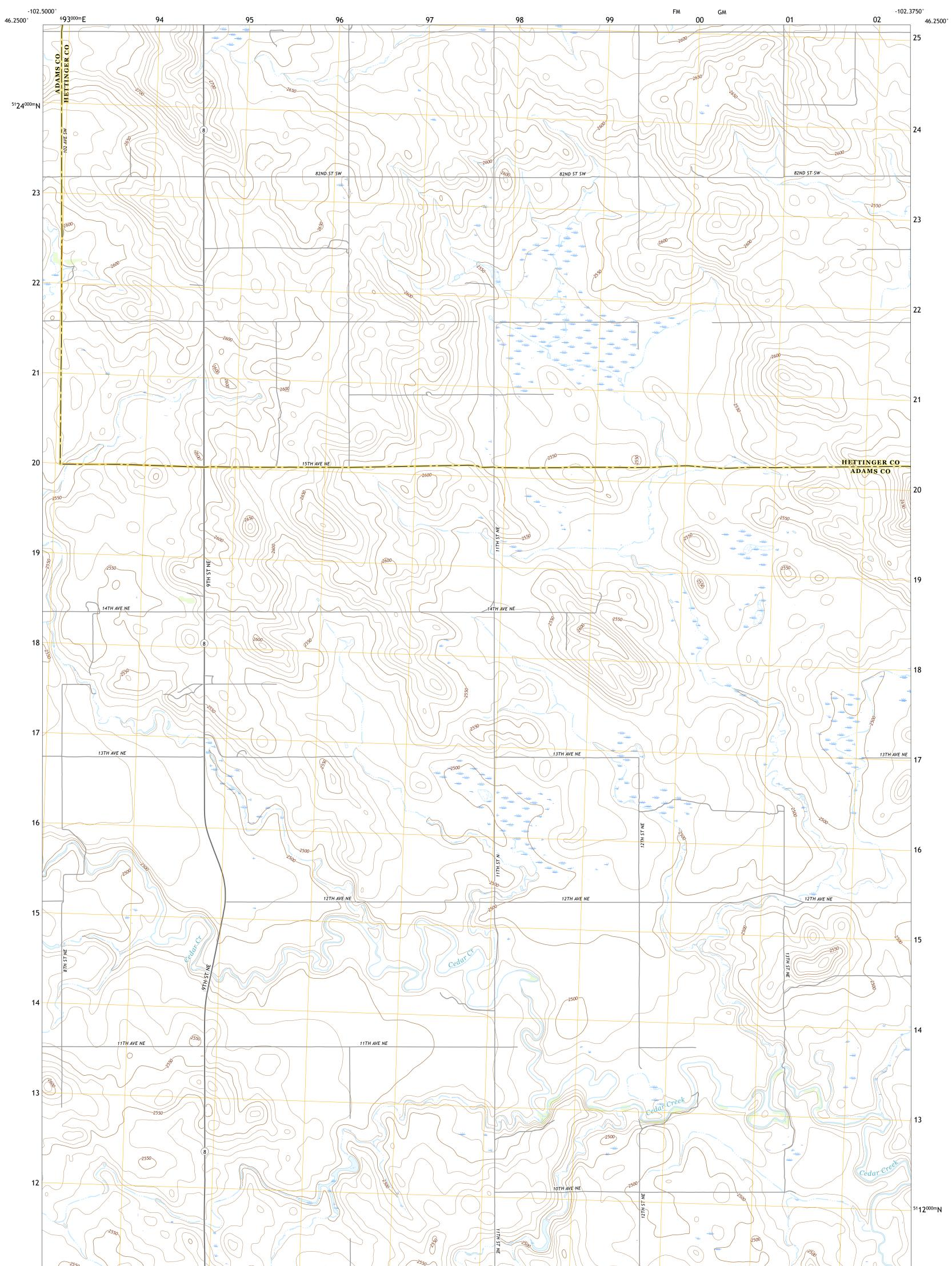
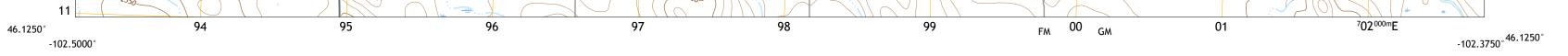


U.S. DEPARTMENT OF THE INTERIOR U.S. GEOLOGICAL SURVEY




PEARL BUTTE NW QUADRANGLE NORTH DAKOTA 7.5-MINUTE SERIES





Produced by the United States Geological Survey North American Datum of 1983 (NAD83) World Geodetic System of 1984 (WGS84). Projection and 1 000-meter grid:Universal Transverse Mercator, Zone 13T This map is not a legal document. Boundaries may be generalized for this map scale. Private lands within government reservations may not be shown. Obtain permission before entering private lands.

Imagery.... Roads..... Names..... Names......Nationa Hydrography......N Contours......N Boundaries.....Multiple sources; Public Land Survey System...... Wetlands......FWS National 2011 2009 2016 2016 1984 Wetlands Inventory





2018

