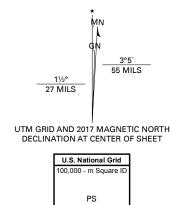


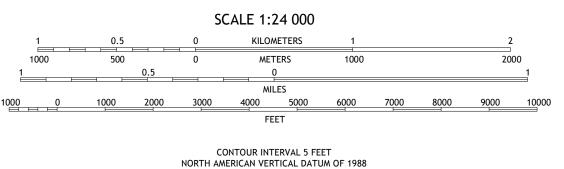
Produced by the United States Geological Survey

North American Datum of 1983 (NAD83) World Geodetic System of 1984 (WGS84). Projection and

1 000-meter grid:Universal Transverse Mercator, Zone 14T

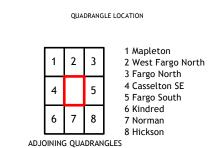


Grid Zone Designation 14T



This map was produced to conform with the National Geospatial Program US Topo Product Standard, 2011.

A metadata file associated with this product is draft version 0.6.18



NORTH DAKOTA