
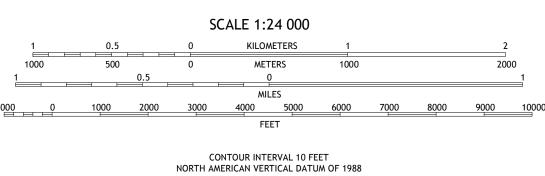


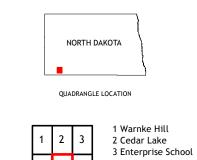
Wetlands.....



Grid Zone Designation



This map was produced to conform with the National Geospatial Program US Topo Product Standard, 2011. A metadata file associated with this product is draft version 0.6.18



ADJOINING QUADRANGLES

4 Scranton NE

5 Wolf Butte

6 Gascoyne 7 Reeder

8 Bucyrus

