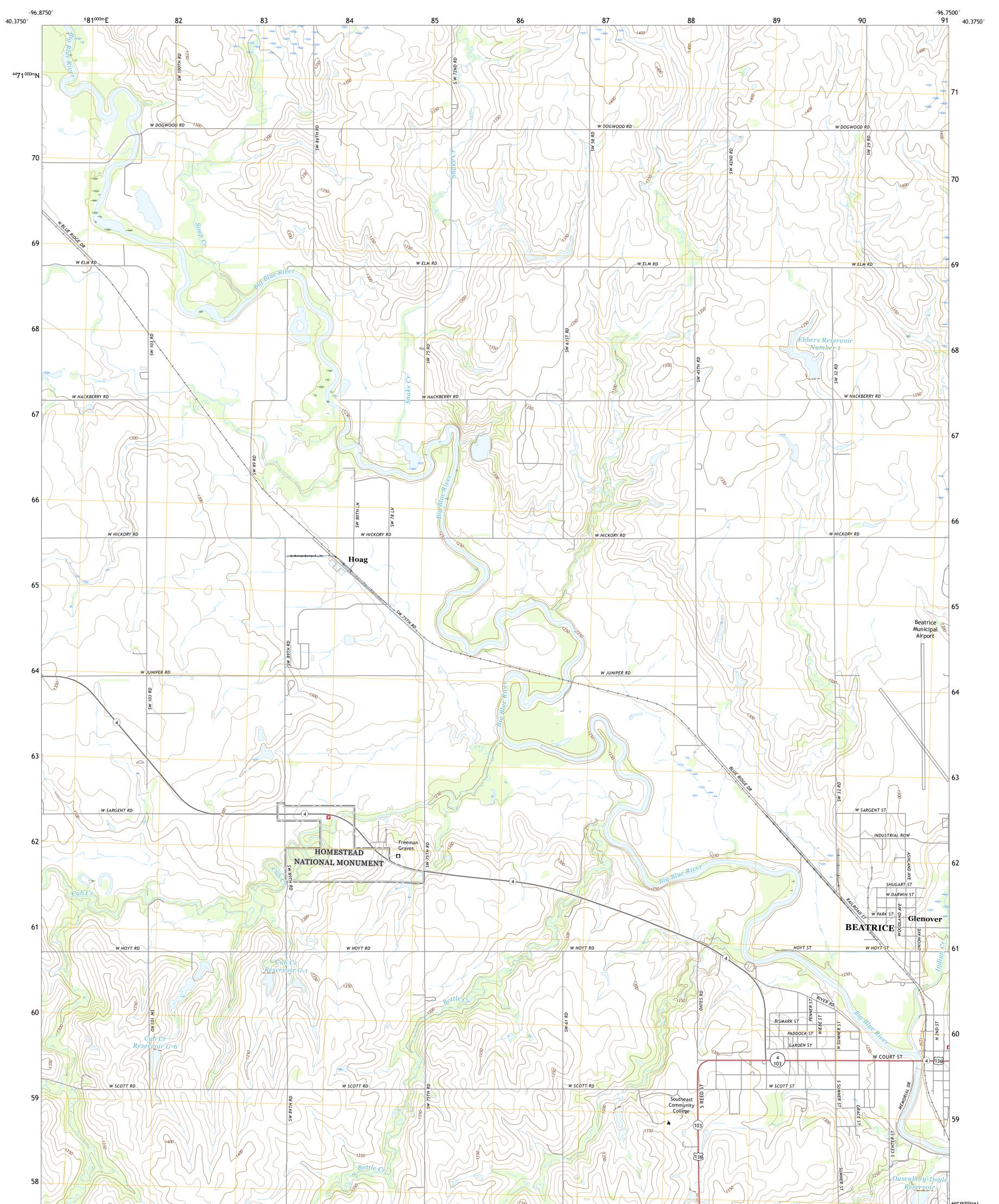
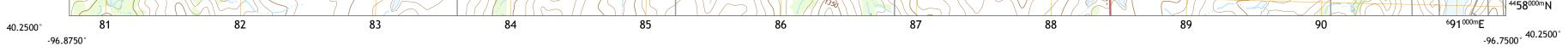


U.S. DEPARTMENT OF THE INTERIOR U.S. GEOLOGICAL SURVEY



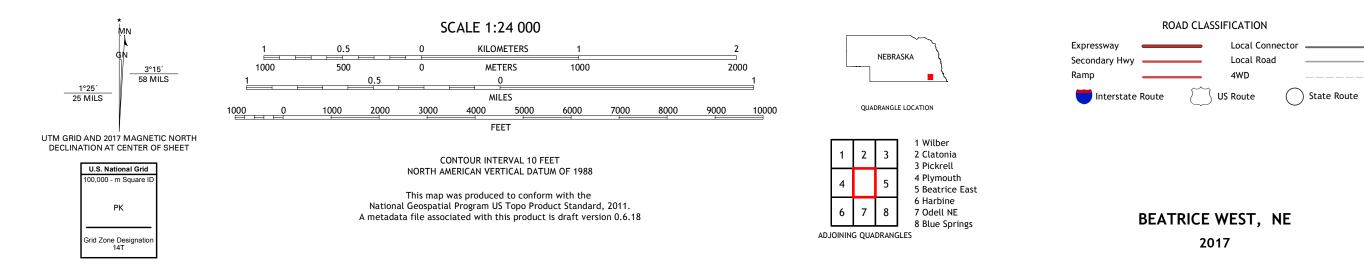
BEATRICE WEST QUADRANGLE NEBRASKA - GAGE COUNTY 7.5-MINUTE SERIES





Produced by the United States Geological Survey North American Datum of 1983 (NAD83) World Geodetic System of 1984 (WGS84). Projection and 1 000-meter grid:Universal Transverse Mercator, Zone 14T This map is not a legal document. Boundaries may be generalized for this map scale. Private lands within government reservations may not be shown. Obtain permission before entering private lands.

Imagery......NAIP, July 2016 - October 2016Roads......U.S.CensusNames......GNIS, 1979 - 2016Hydrography.....National Hydrography Dataset, 2003 - 2015Contours.....National Elevation Dataset, 2000 - 2011Boundaries.....Multiple sources; see metadata file 2014 - 2016Public Land Survey System......BLM, 2017Wetlands.....FWSNational WetlandsInventory1981



NSN. 7 6 4 3 0 1 6 3 8 0 8 9 5 NGA REF NO. US GS X 2 4 K 2 8 8 6