
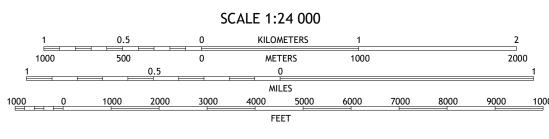


Produced by the United States Geological Survey



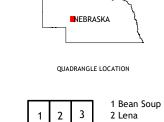
SM LM

KL LL



CONTOUR INTERVAL 20 FEET NORTH AMERICAN VERTICAL DATUM OF 1988

This map was produced to conform with the National Geospatial Program US Topo Product Standard.



Secondary Hwy -

Interstate Route

ROAD CLASSIFICATION

US Route

Local Road

4WD