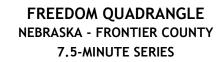
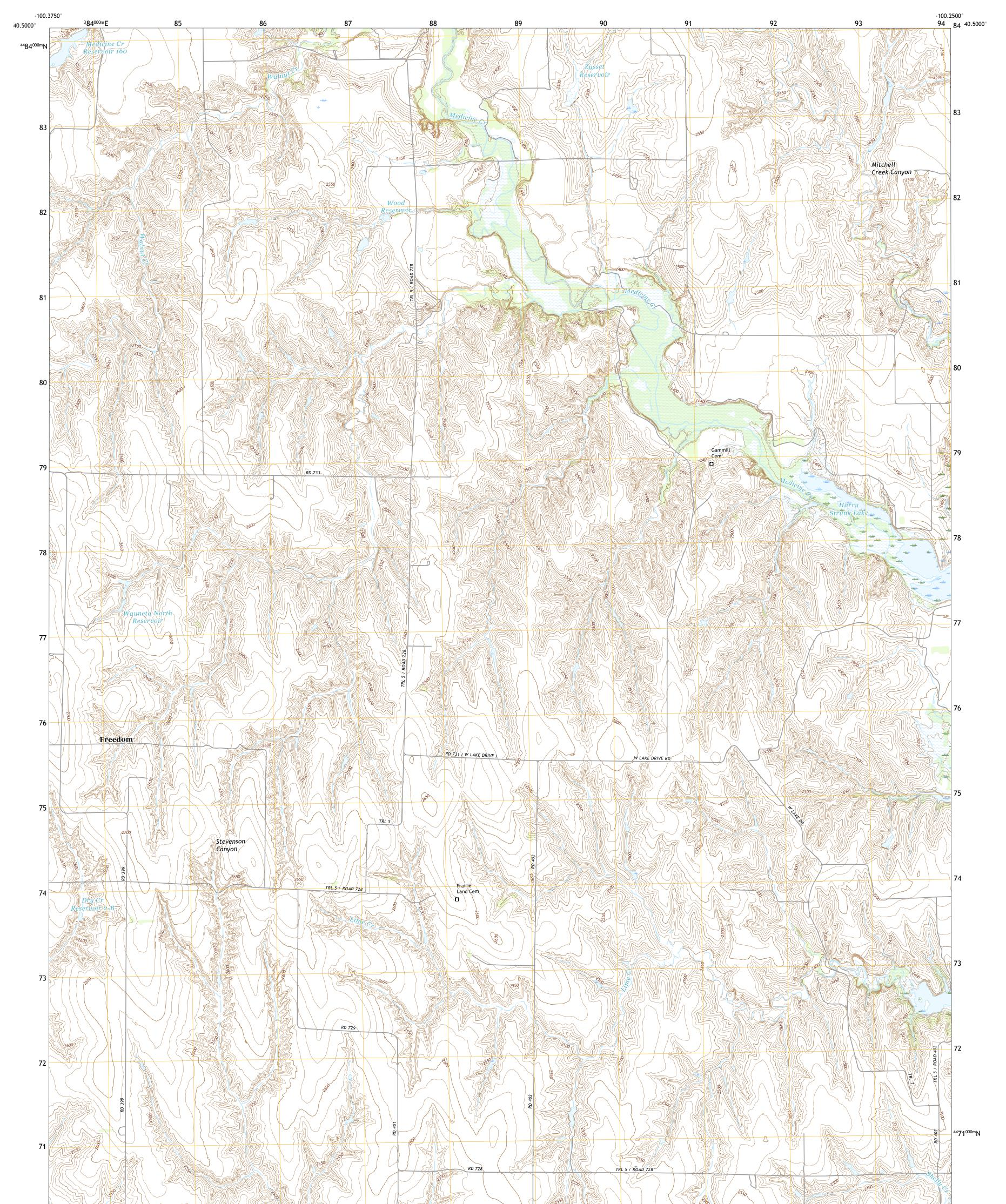


## U.S. DEPARTMENT OF THE INTERIOR U.S. GEOLOGICAL SURVEY









Produced by the United States Geological Survey North American Datum of 1983 (NAD83) World Geodetic System of 1984 (WGS84). Projection and 1 000-meter grid:Universal Transverse Mercator, Zone 14T This map is not a legal document. Boundaries may be generalized for this map scale. Private lands within government reservations may not be shown. Obtain permission before entering private lands.

 Imagery......NAIP, August 2016 - October 2016

 Roads......U.S.
 Census Bureau, 2015

 Names......GNIS, 1979 - 2016


 Hydrography.....National Hydrography Dataset, 2004 - 2016

 Contours.....National Elevation Dataset, 2011

 Boundaries.....Multiple sources; see metadata file 2014 - 2016

 Public Land Survey System......BLM, 2017

 Wetlands.....FWS
 National Wetlands Inventory 1981



## NSN. 7 6 4 3 0 1 6 3 8 1 2 8 1 NGA REF NO. US GSX 2 4 K 1 6 3 5 1