
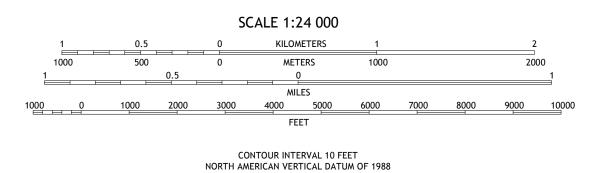


U.S. DEPARTMENT OF THE INTERIOR

**U.S. GEOLOGICAL SURVEY** 

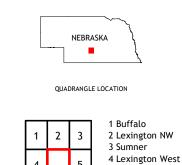


Grid Zone Designation 14T



This map was produced to conform with the National Geospatial Program US Topo Product Standard, 2011.

A metadata file associated with this product is draft version 0.6.18



ADJOINING QUADRANGLES

5 Lexington SE

6 Johnson Lake 7 Bertrand NW

8 Overton

