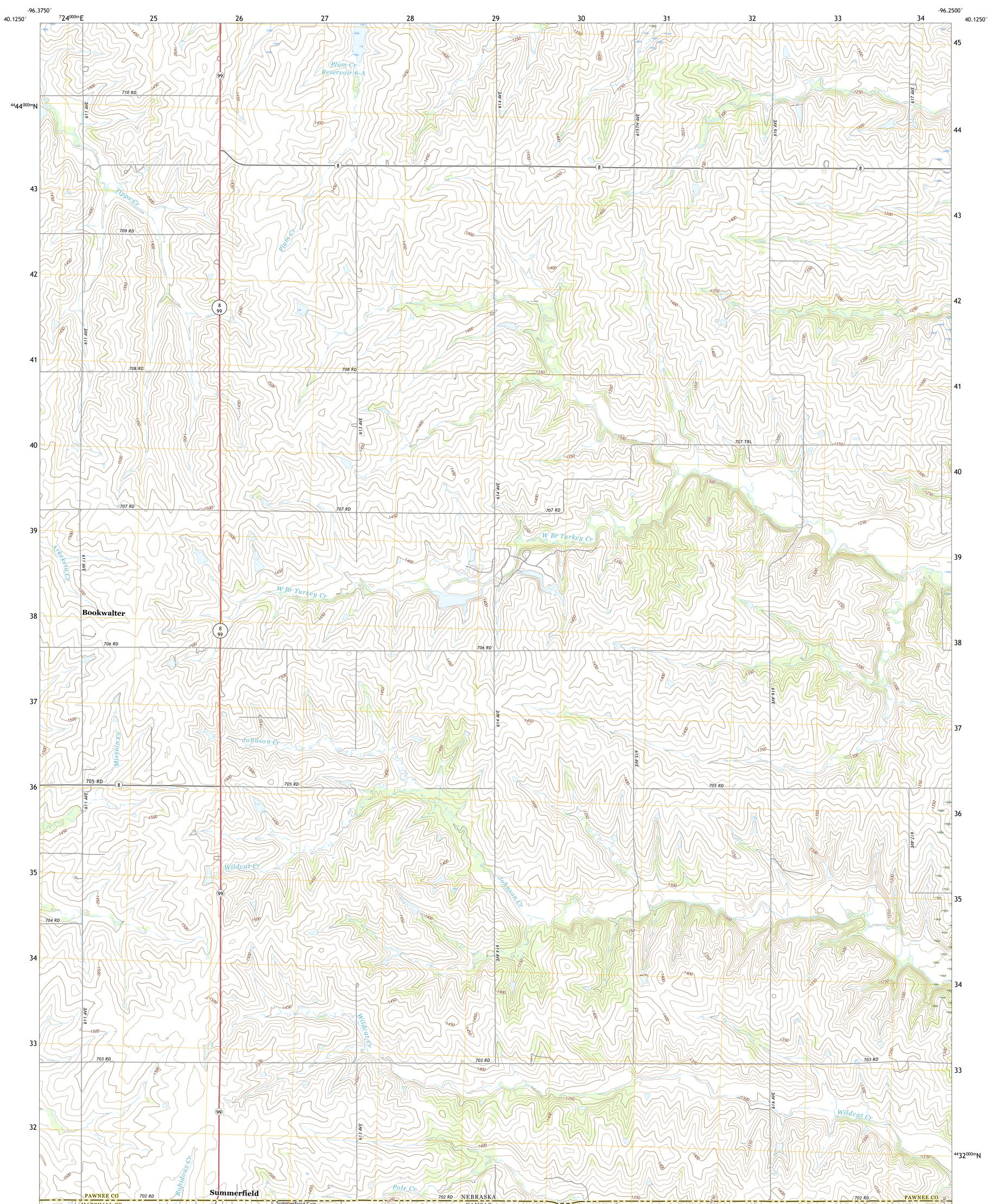



## U.S. DEPARTMENT OF THE INTERIOR U.S. GEOLOGICAL SURVEY



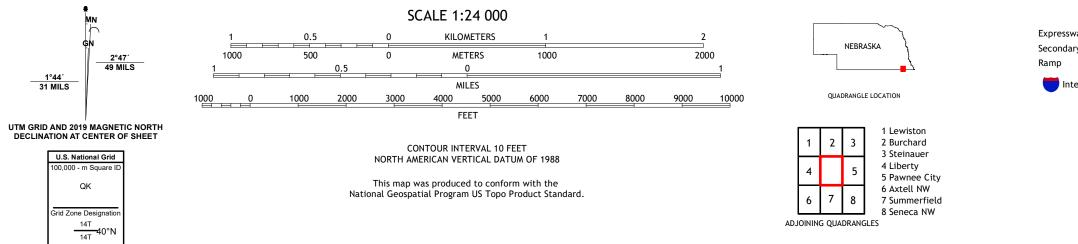
LIBERTY SE QUADRANGLE NEBRASKA - KANSAS 7.5-MINUTE SERIES





Produced by the United States Geological Survey North American Datum of 1983 (NAD83) World Geodetic System of 1984 (WGS84). Projection and 1 000-meter grid:Universal Transverse Mercator, Zone 14T\14S This map is not a legal document. Boundaries may be generalized for this map scale. Private lands within government reservations may not be shown. Obtain permission before entering private lands.

Imagery......NAIP, July 2017 - July 2020 Roads......GNIS, 1979 - 2020 Hydrography......GNIS, 1979 - 2020 Hydrography......National Hydrography Dataset, 2001 - 2018 Contours.....National Elevation Dataset, 2019 Boundaries......Multiple sources; see metadata file 2018 - 2019 Public Land Survey System......BLM, 2016 - 2020 Wetlands.....FWS National Wetlands Inventory 1981 - 1985





LIBERTY SE, NE, KS

2021

