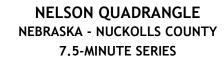
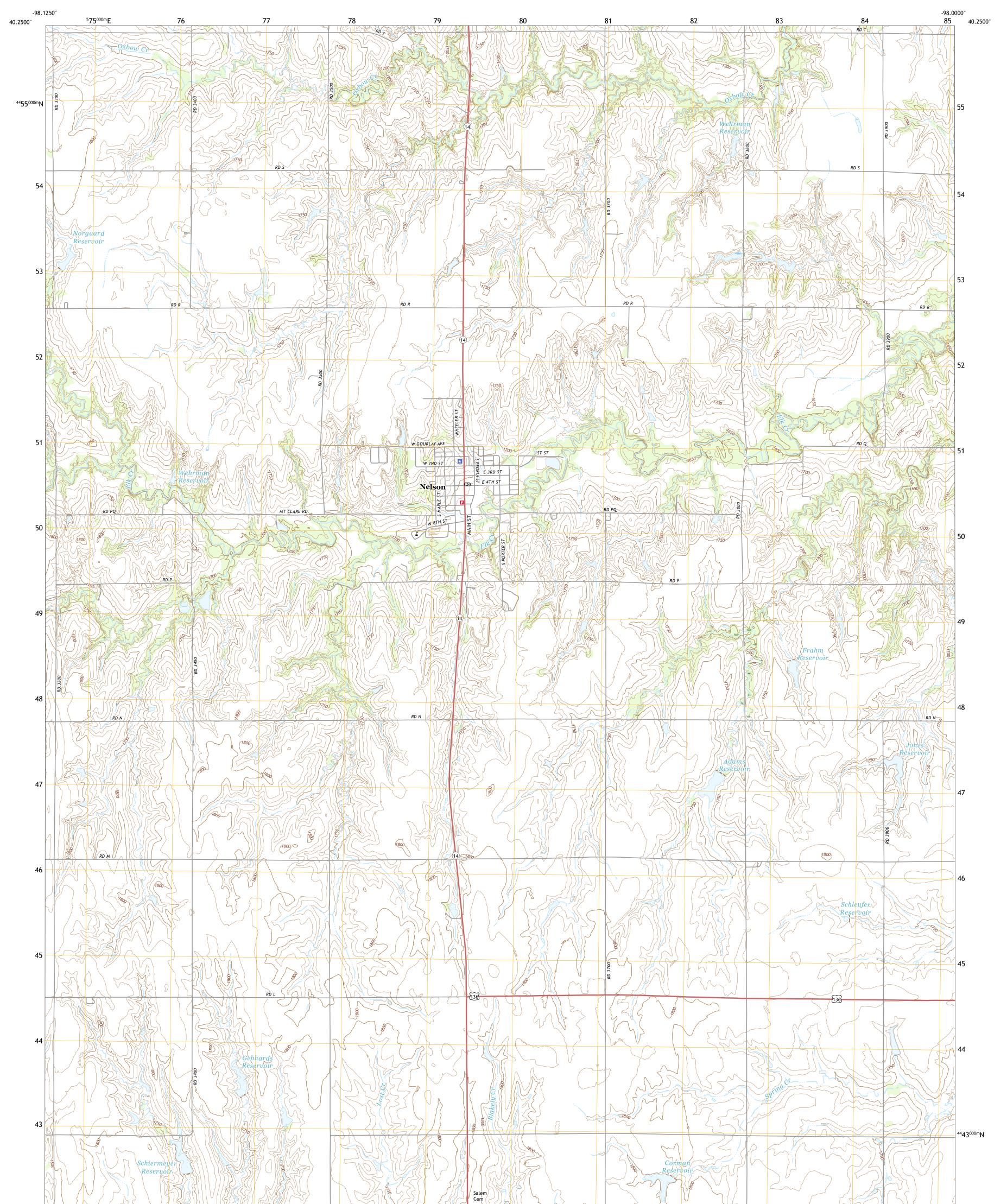
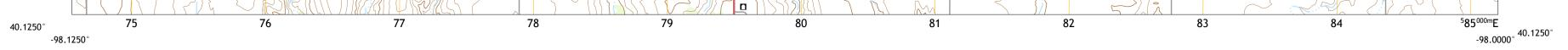


U.S. DEPARTMENT OF THE INTERIOR U.S. GEOLOGICAL SURVEY









Produced by the United States Geological Survey North American Datum of 1983 (NAD83) World Geodetic System of 1984 (WGS84). Projection and 1 000-meter grid:Universal Transverse Mercator, Zone 14T This map is not a legal document. Boundaries may be generalized for this map scale. Private lands within government reservations may not be shown. Obtain permission before entering private lands.

Imagery......NAIP, August 2016 - October 2016Roads......U.S.CensusBureau,2015Names......GNIS, 1979 - 2017Hydrography.....National Hydrography Dataset,2004 - 2016Contours.....National ElevationDataset,2011Boundaries.....Multiple sources;see metadata file2014 - 2016Public Land Survey System......BLM,2017Wetlands.....FWSNational WetlandsInventory1981 - 2007

