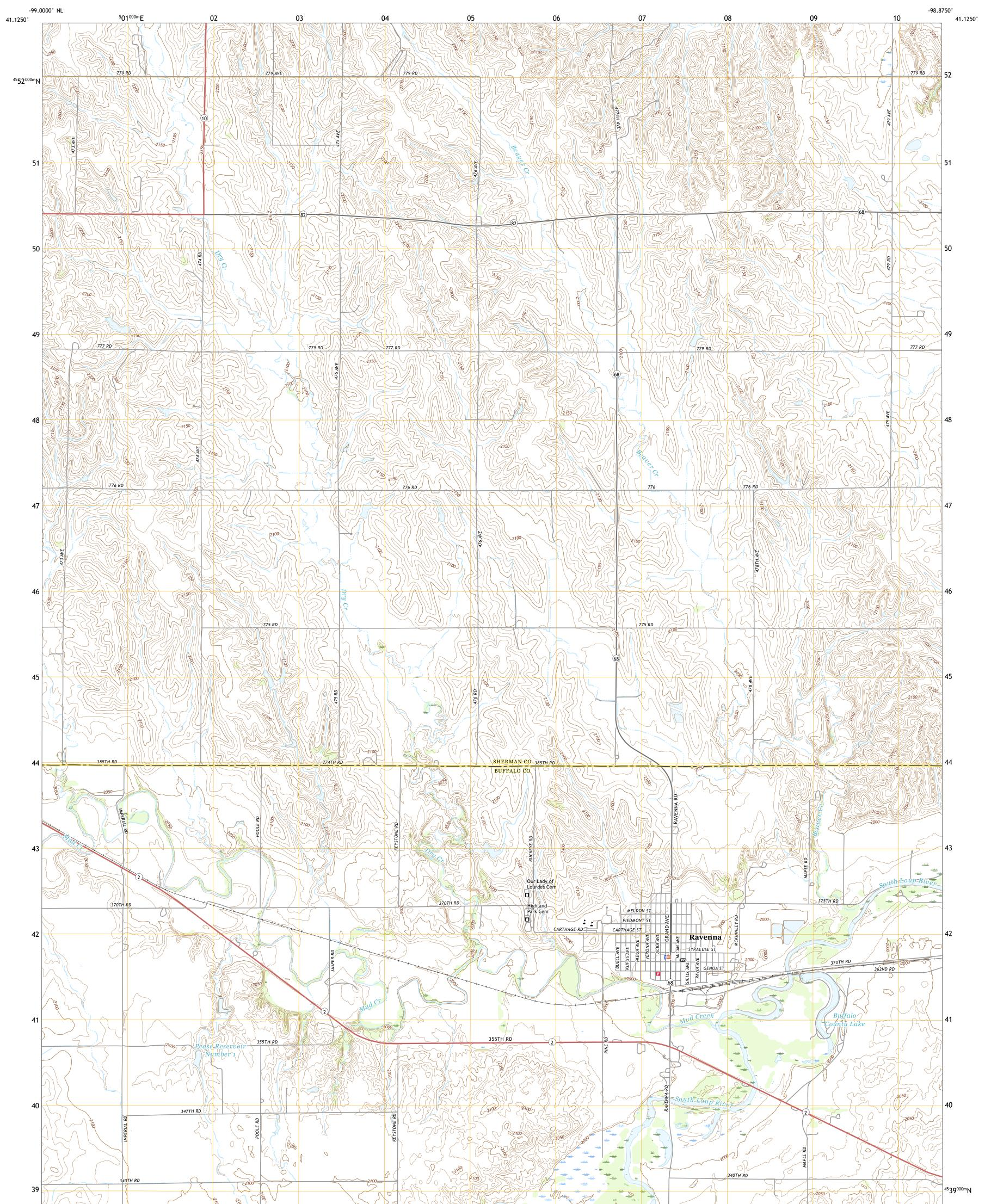


U.S. DEPARTMENT OF THE INTERIOR U.S. GEOLOGICAL SURVEY

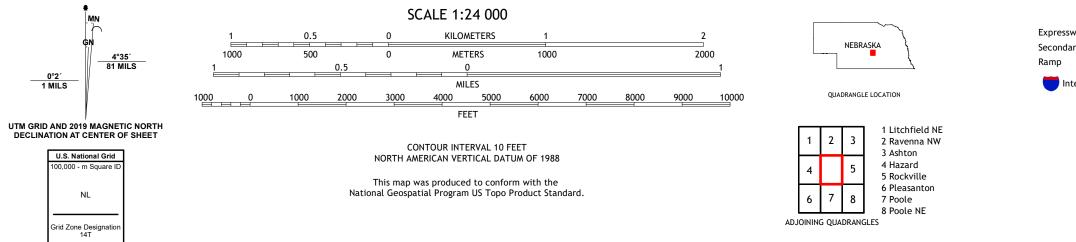


RAVENNA QUADRANGLE NEBRASKA 7.5-MINUTE SERIES






Produced by the United States Geological Survey North American Datum of 1983 (NAD83) World Geodetic System of 1984 (WGS84). Projection and 1 000-meter grid:Universal Transverse Mercator, Zone 14T This map is not a legal document. Boundaries may be generalized for this map scale. Private lands within government reservations may not be shown. Obtain permission before entering private lands.



ROAD CLASSIFICATION
Expressway
Secondary Hwy
Ramp
US Route
US Route
State Route



NSN. 7643016381818 NGA REF NO.U SG SX 24 K 37156