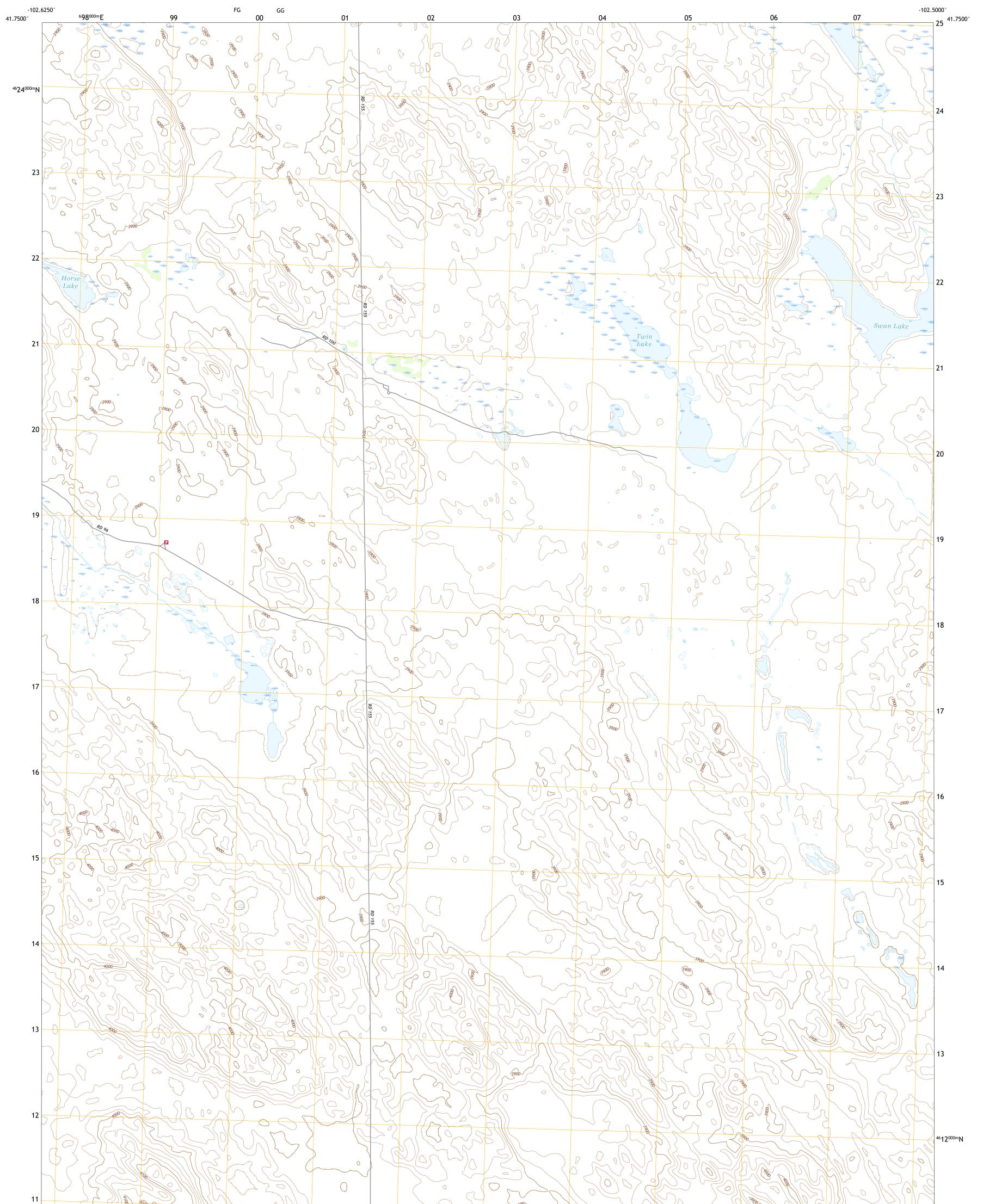





RICHARDSON LAKE QUADRANGLE NEBRASKA - GARDEN COUNTY 7.5-MINUTE SERIES





Produced by the United States Geological Survey North American Datum of 1983 (NAD83) World Geodetic System of 1984 (WGS84). Projection and 1 000-meter grid:Universal Transverse Mercator, Zone 13T This map is not a legal document. Boundaries may be generalized for this map scale. Private lands within government reservations may not be shown. Obtain permission before entering private lands.

 Imagery......NAIP, July 2020 - July 2020

 Roads......NAIP, July 2020 - July 2020

 Roads......NaIP, July 2020 - July 2020

 Roads......Naiperstanding

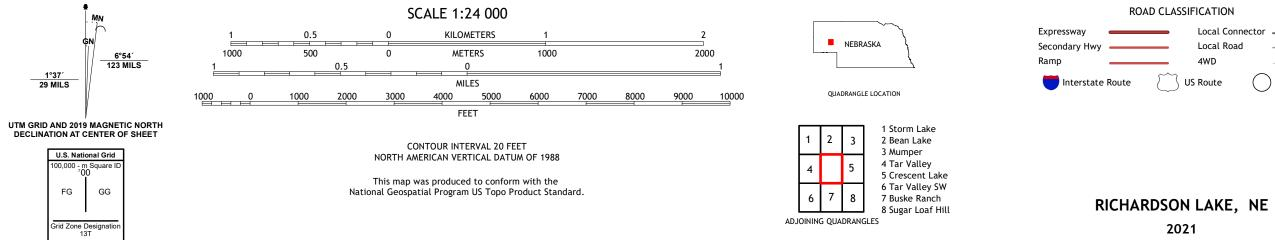
 Hydrography......National Hydrography Dataset, 2006 - 2019

 Contours......National Elevation Dataset, 2002

 Boundaries.......Multiple sources; see metadata file 2018 - 2019

 Public Land Survey System.......BLM, 2020

 Wetlands......FWS National Wetlands Inventory Not Available





2021

