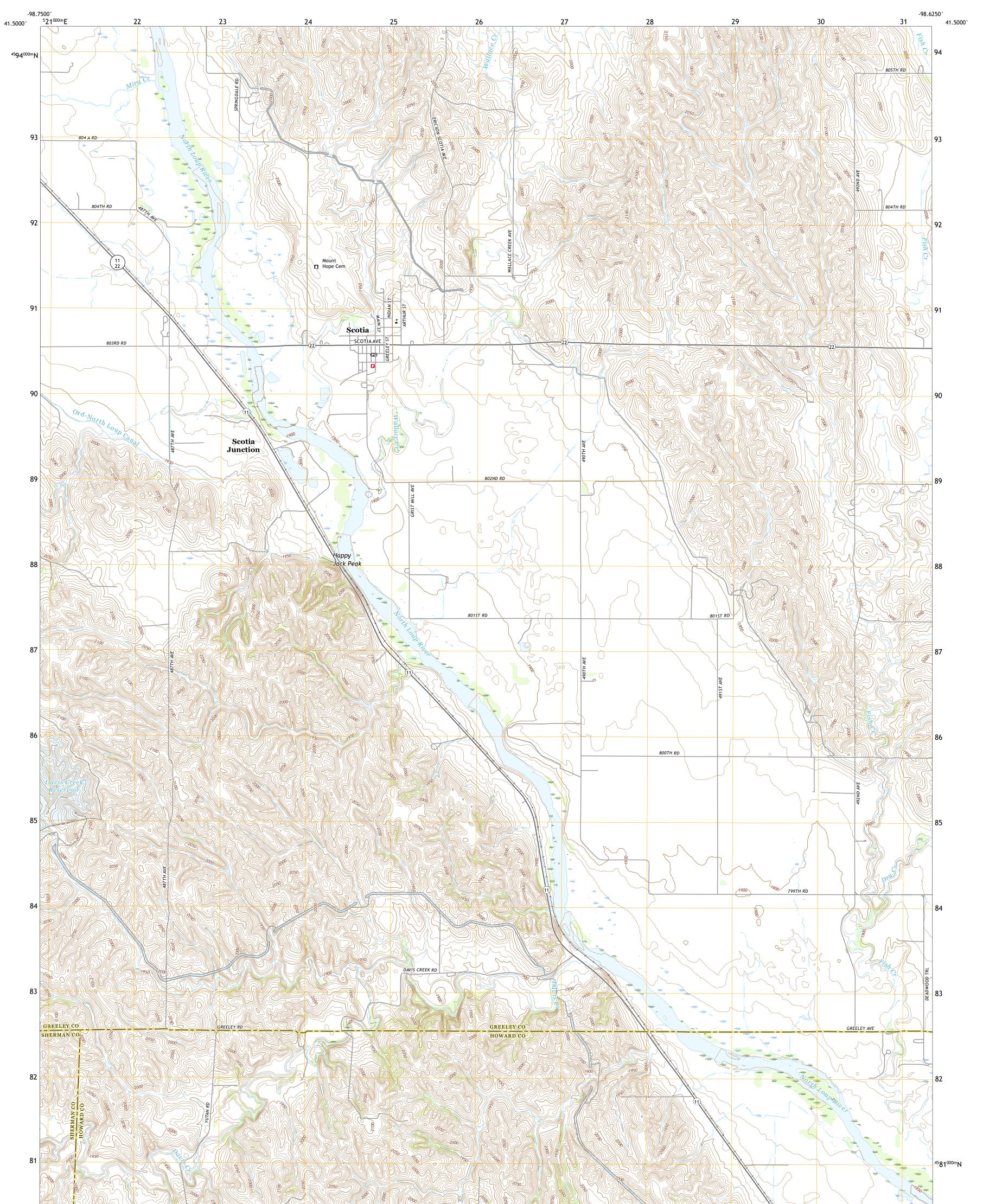
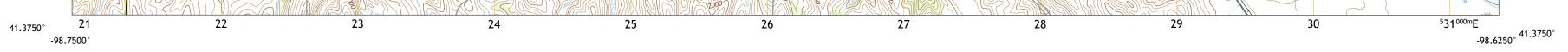


SCOTIA QUADRANGLE NEBRASKA 7.5-MINUTE SERIES

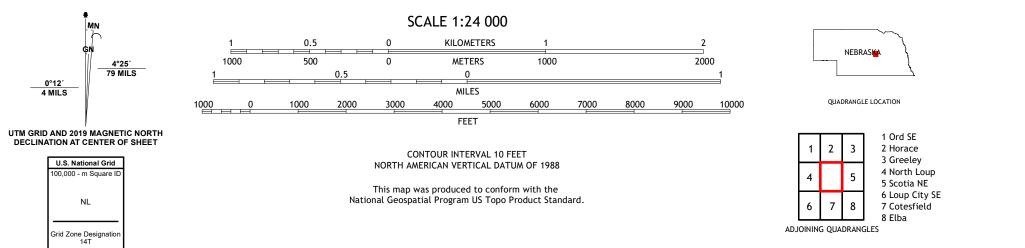




Produced by the United States Geological Survey North American Datum of 1983 (NAD83) World Geodetic System of 1984 (WGS84). Projection and 1 000-meter grid:Universal Transverse Mercator, Zone 14T This map is not a legal document. Boundaries may be generalized for this map scale. Private lands within government reservations may not be shown. Obtain permission before entering private lands.

Imagery......NAIP, August 2020 - August 2020 Roads......U.S. Census Bureau, 2015 Names......GNIS, 1979 - 2020 Hydrography......GNIS, 1979 - 2020 Hydrography......National Hydrography Dataset, 2006 - 2019 Contours.....National Elevation Dataset, 2018 Boundaries.....Multiple sources; see metadata file 2018 - 2019 Public Land Survey System.....BLM, 2020 Wetlands......BLM, 2020

0°12′ 4 MILS



ROAD CLASSIFICATION Local Connector Expressway Local Road Secondary Hwy 🗕 _____ Ramp 4WD _____ US Route State Route 🛑 Interstate Route

SCOTIA, NE

2021

