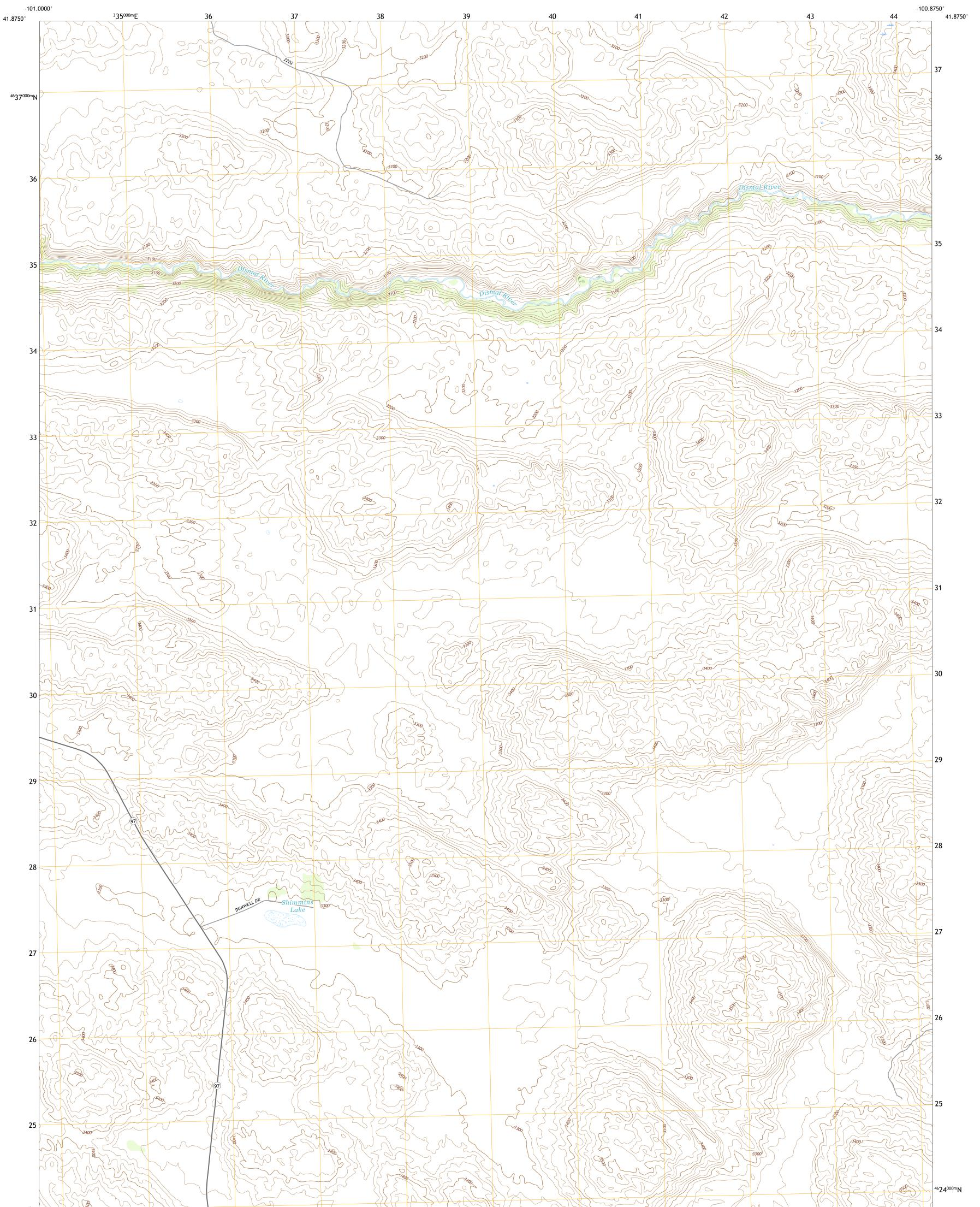
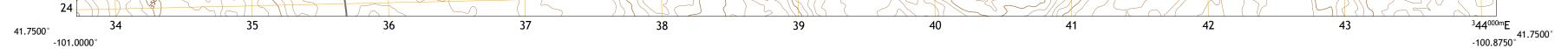


U.S. DEPARTMENT OF THE INTERIOR U.S. GEOLOGICAL SURVEY



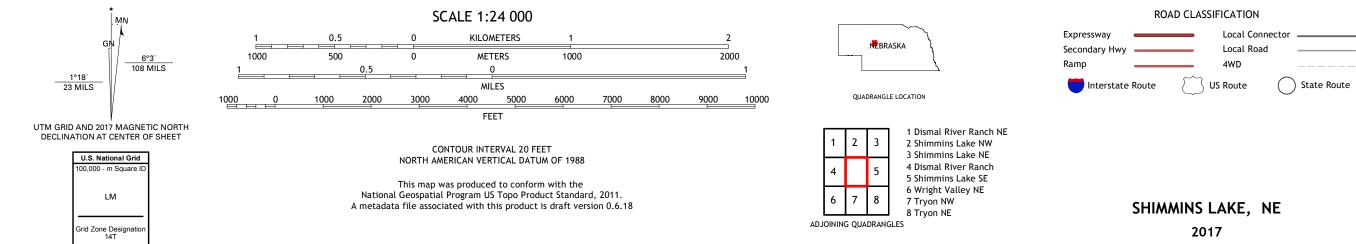
SHIMMINS LAKE QUADRANGLE NEBRASKA - HOOKER COUNTY 7.5-MINUTE SERIES





Produced by the United States Geological Survey North American Datum of 1983 (NAD83) World Geodetic System of 1984 (WGS84). Projection and 1 000-meter grid:Universal Transverse Mercator, Zone 14T This map is not a legal document. Boundaries may be generalized for this map scale. Private lands within government reservations may not be shown. Obtain permission before entering private lands.

Imagery..... Roads..... Names.....NAIP, July 2016 - October 2016 U.S. Census Bureau, 2015GNIS, Not Available



NSN. 7643016381903 NGA REF NO. US GS X 24 K 41090
