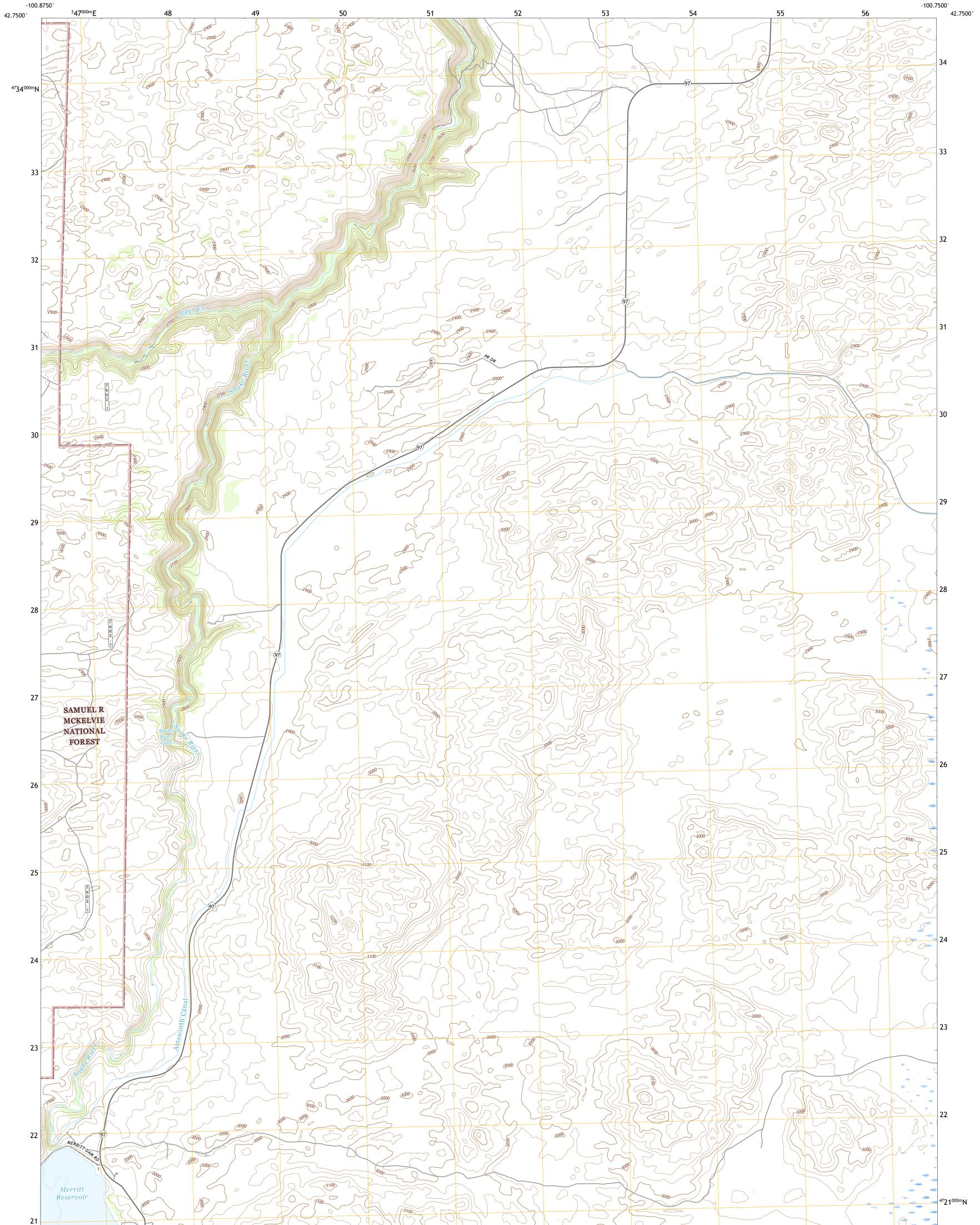


SNAKE RIVER FALLS QUADRANGLE NEBRASKA - CHERRY COUNTY 7.5-MINUTE SERIES

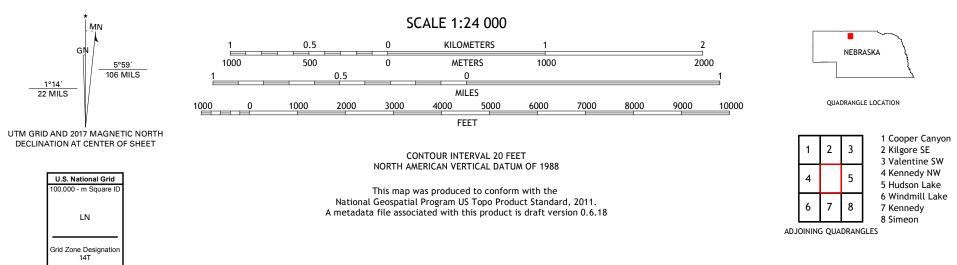
UTSIST STRUCT

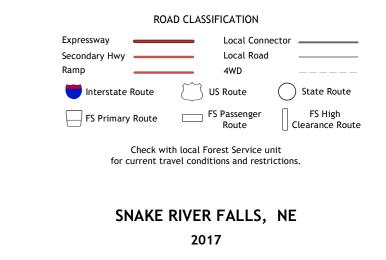




Produced by the United States Geological Survey North American Datum of 1983 (NAD83) World Geodetic System of 1984 (WGS84). Projection and 1 000-meter grid:Universal Transverse Mercator, Zone 14T This map is not a legal document. Boundaries may be generalized for this map scale. Private lands within government reservations may not be shown. Obtain permission before entering private lands.

Imagery......NAIP, July 2016 - October 2016 Roads.......U.S. Census Bureau, 2015 Roads within US Forest Service Lands......FSTopo Data with limited Forest Service updates, 2017 Names......GNIS, 1979 Hydrography.....National Hydrography Dataset, 2004 - 2016 Contours....National Elevation Dataset, 2003 Boundaries.....Multiple sources; see metadata file 2017 Public Land Survey System.......BLM, 2017 Wetlands......BLM, 2012





## NSN. 7 6 4 3 0 1 6 3 8 1 9 2 1 NGA REF NO. US GSX24 K 4 1 8 6 4