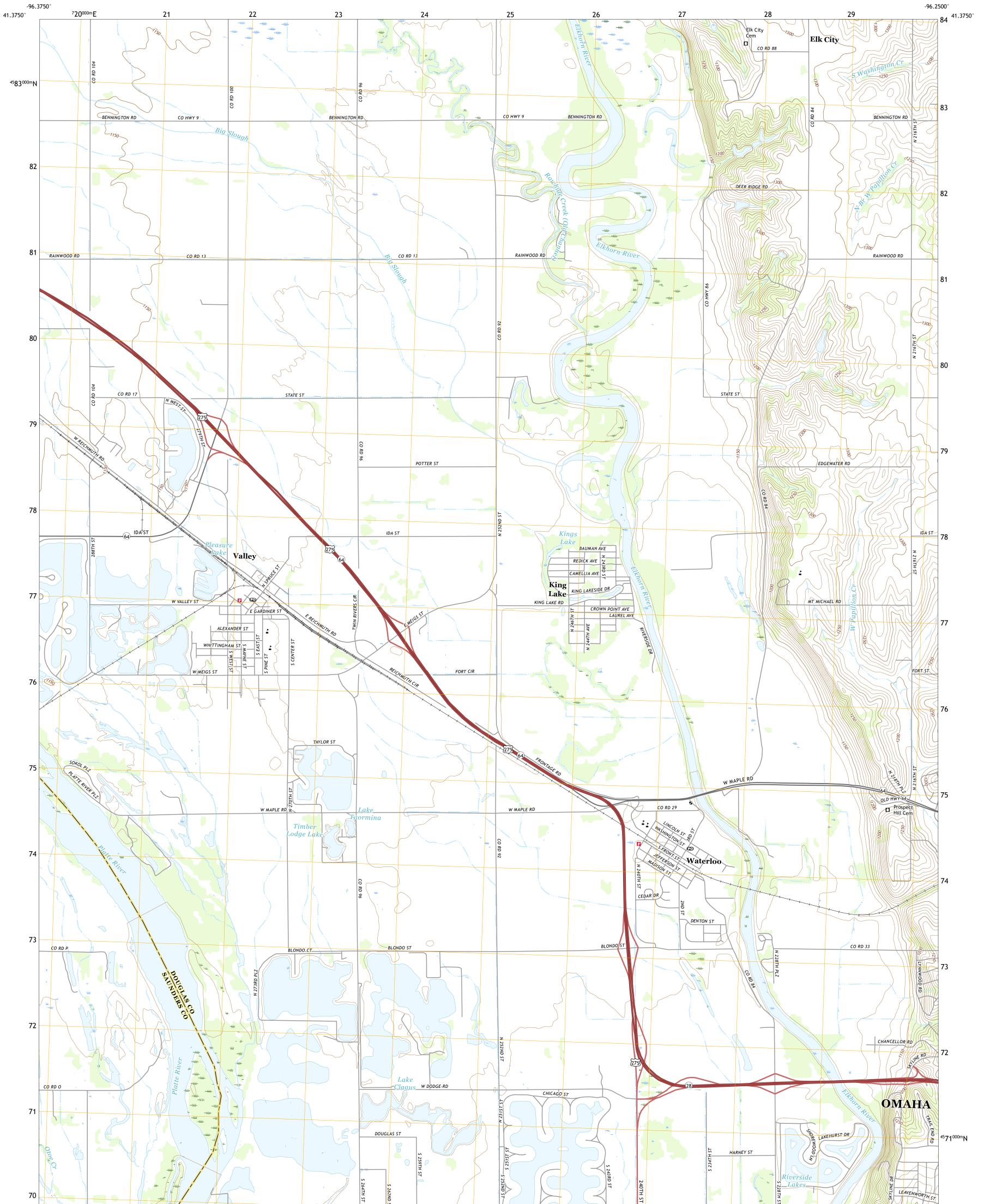
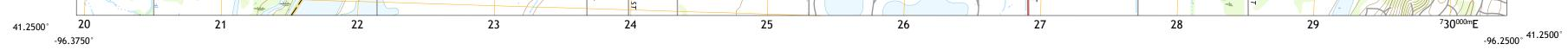


## U.S. DEPARTMENT OF THE INTERIOR U.S. GEOLOGICAL SURVEY



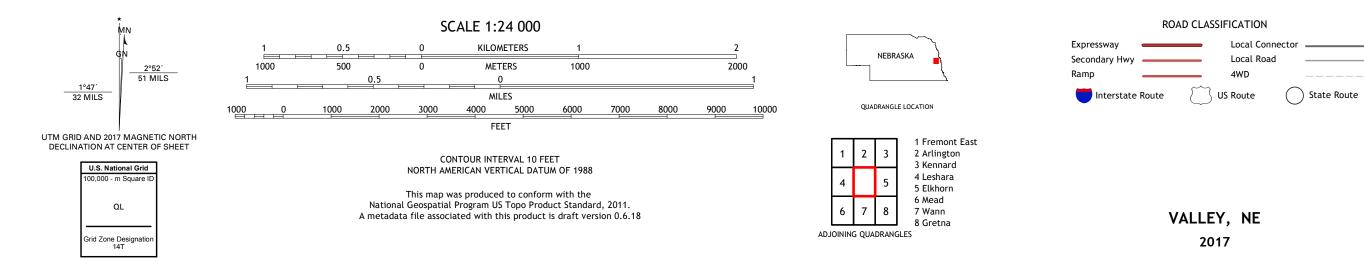
VALLEY QUADRANGLE NEBRASKA 7.5-MINUTE SERIES





Produced by the United States Geological Survey North American Datum of 1983 (NAD83) World Geodetic System of 1984 (WGS84). Projection and 1 000-meter grid: Universal Transverse Mercator, Zone 14T This map is not a legal document. Boundaries may be generalized for this map scale. Private lands within government reservations may not be shown. Obtain permission before entering private lands.

......NAIP, July 2016 - October 2016 U.S. Census Bureau, 2015 ......GNIS, 1979 - 2017 Imagery... Roads..... Names..... 



## NSN. 7643016382057 NGA REF NO. USGSX24K46558

\_\_\_\_