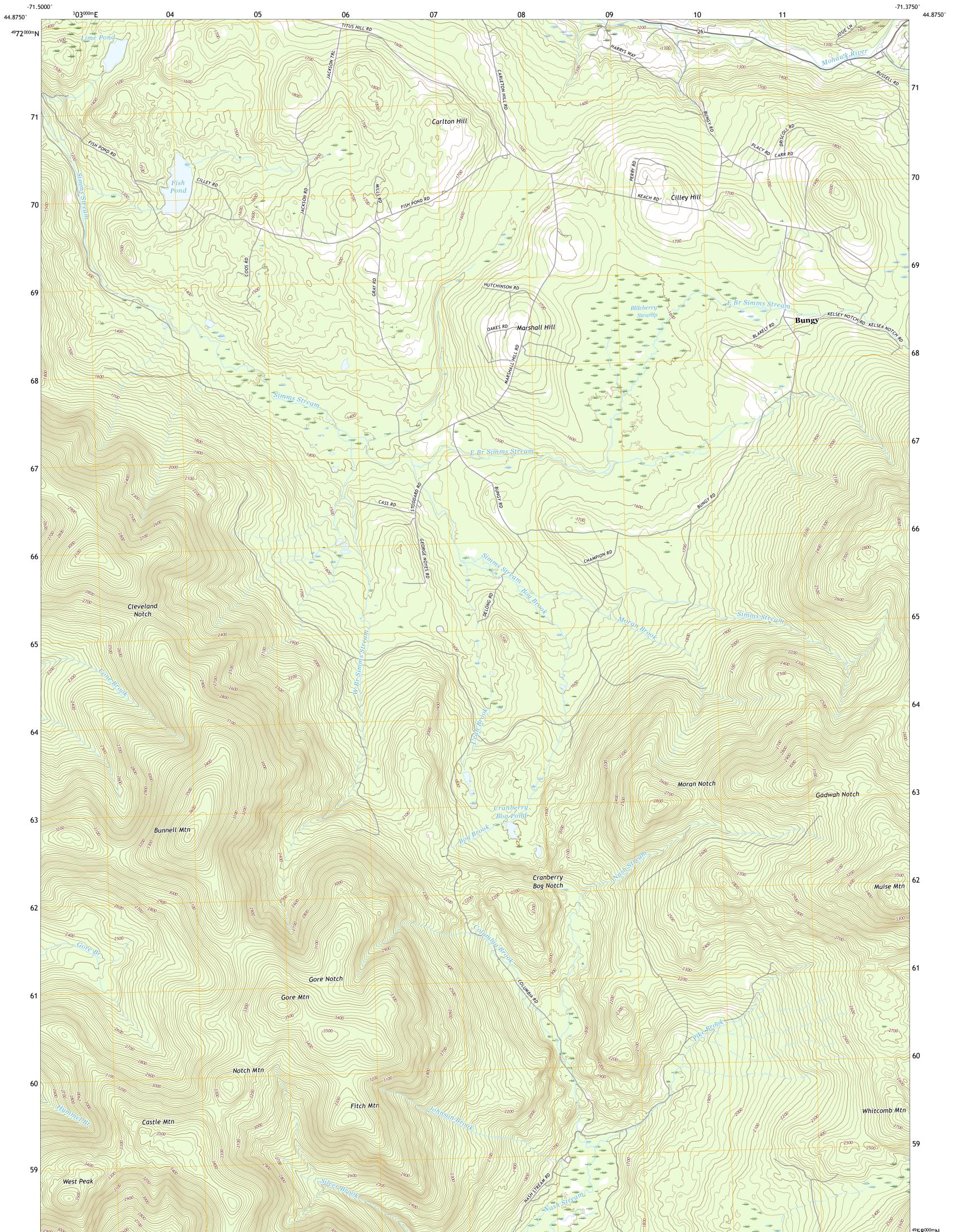



The National Map US Topo

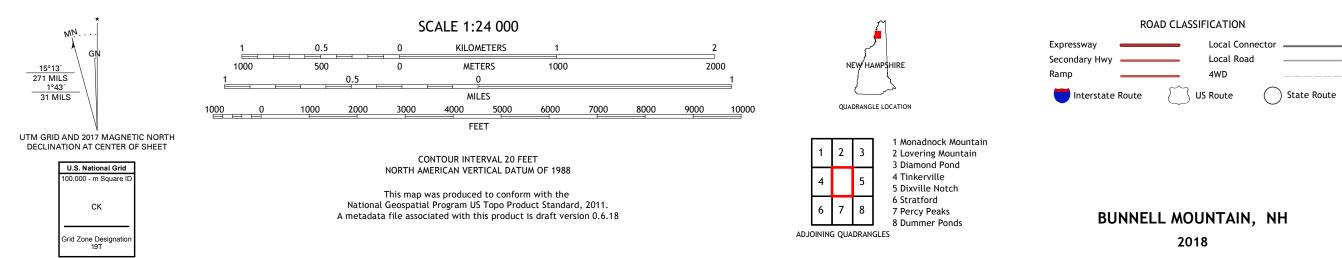
BUNNELL MOUNTAIN QUADRANGLE NEW HAMPSHIRE - COOS COUNTY 7.5-MINUTE SERIES





Produced by the United States Geological Survey North American Datum of 1983 (NAD83) World Geodetic System of 1984 (WGS84). Projection and 1 000-meter grid:Universal Transverse Mercator, Zone 19T This map is not a legal document. Boundaries may be generalized for this map scale. Private lands within government reservations may not be shown. Obtain permission before entering private lands.

.....NAIP, September 2016 - October 2016 U.S. Census Bureau, 2017GNIS, 1980 - 2018National Hydrography Dataset, 2003 - 2018National Elevation Dataset, 2007Aultiple sources; see metadata file 2016 - 2017 Imagery.... Roads..... Names..... Wetlands... ..FWS National Wetlands Inventory 1986 - 2011



NSN. 7 6 4 3 0 1 6 3 8 2 1 7 3 0GS X 2 4 K 4 5 2 8
