
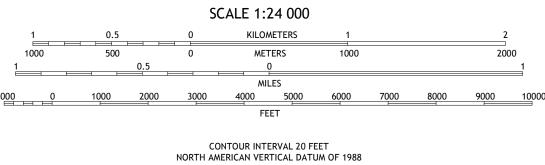


Wetlands...

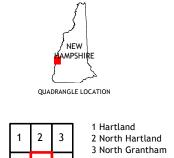
..FWS National Wetlands Inventory 1985 - 1993



Grid Zone Designation



This map was produced to conform with the National Geospatial Program US Topo Product Standard, 2011. A metadata file associated with this product is draft version 0.6.18



ADJOINING QUADRANGLES

4 Windsor 5 Grantham

6 Springfield 7 Claremont South

8 Newport



