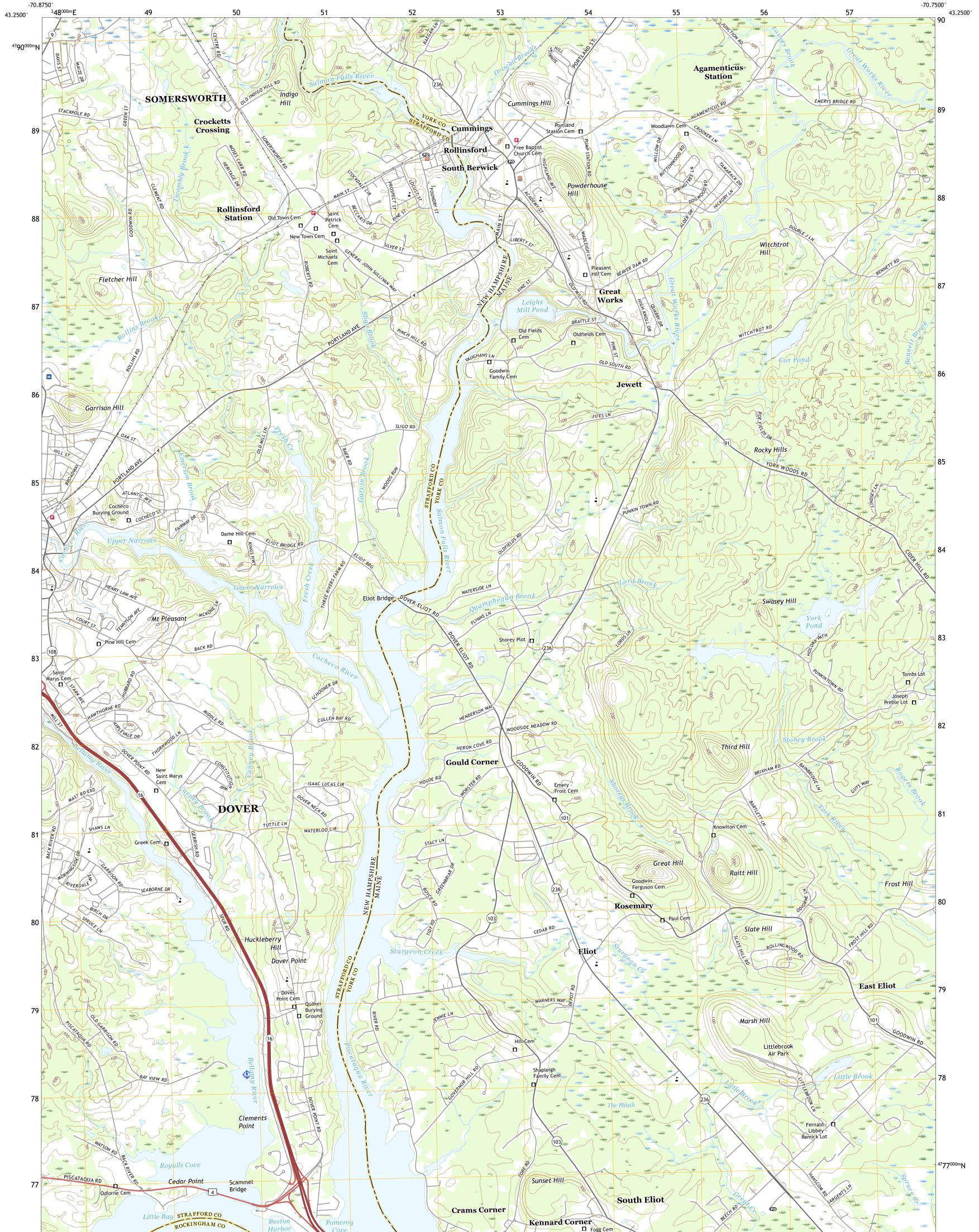




DOVER EAST QUADRANGLE NEW HAMPSHIRE - MAINE 7.5-MINUTE SERIES





Produced by the United States Geological Survey North American Datum of 1983 (NAD83) World Geodetic System of 1984 (WGS84). Projection and 1 000-meter grid:Universal Transverse Mercator, Zone 19T This map is not a legal document. Boundaries may be generalized for this map scale. Private lands within government reservations may not be shown. Obtain permission before entering private lands.

......NAIP, August 2018 - October 2018 U.S. Census Bureau, 2017 ......GNIS, 1980 - 2020 Imagery.... Roads..... Names..... .....National Hydrography Dataset, 1899 - 2019 .....National Elevation Dataset, 2005 - 2015 ....Multiple sources; see metadata file 2018 - 2019 Hydrography..... Contours.. Boundaries... ..FWS National Wetlands Inventory 2001 - 2012 Wetlands...

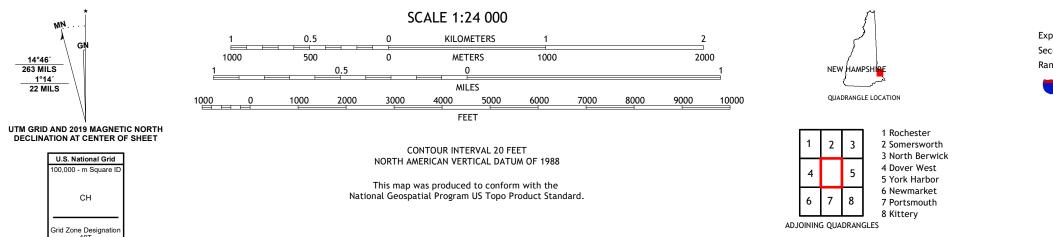
MN


СН

Grid Zone Designati 19T

14°46′ 263 MILS

1°14′ 22 MILS





DOVER EAST, NH, ME

2021

