


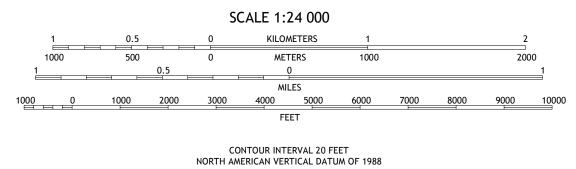
Wetlands...

..FWS National Wetlands Inventory 1985 - 1986

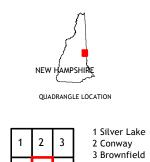


CJ

Grid Zone Designation



This map was produced to conform with the National Geospatial Program US Topo Product Standard, 2011. A metadata file associated with this product is draft version 0.6.18



ADJOINING QUADRANGLES

4 Ossipee Lake 5 Kezar Falls

8 West Newfield

6 Tuftonboro 7 Ossipee





