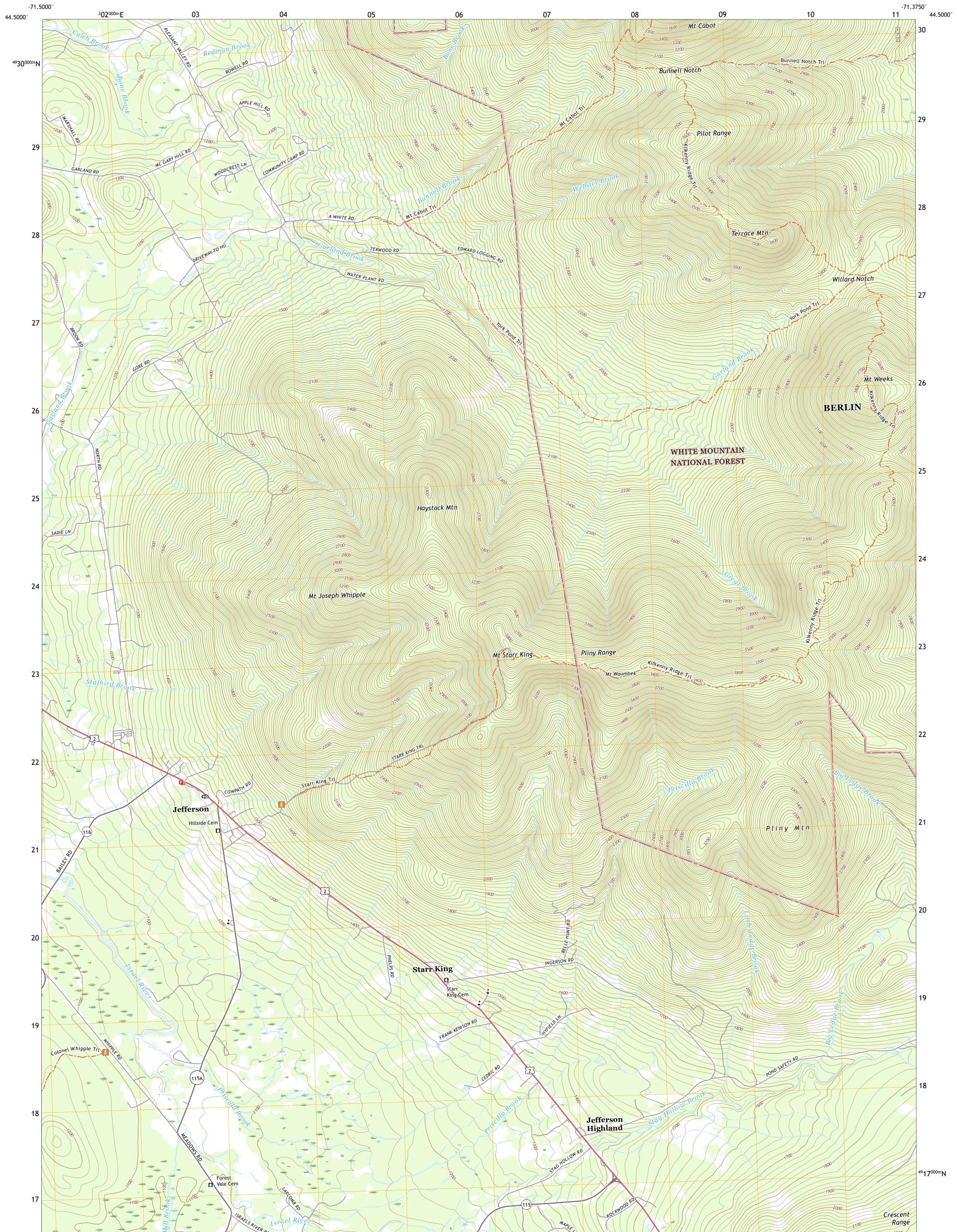




USS STREET

JEFFERSON QUADRANGLE NEW HAMPSHIRE - COOS COUNTY 7.5-MINUTE SERIES





SCALE 1:24 000 1 0.5 000 500 1000 0

WN.

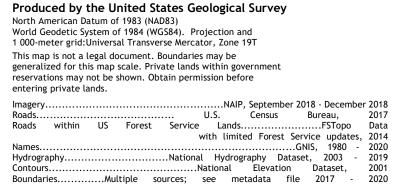
U.S. National Grid 100,000 - m Square ID

СК


Grid Zone Designation 19T

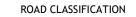
14°51′ 264 MILS

1°42′ 30 MILS



Wetlands......FWS National Wetlands Inventory 1986 - 2009





NEW HAMPSH

1 2 3

5 7 8

ADJOINING QUADRANGLES

5

QUADRANGLE LOCATION

1 Groveton

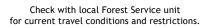
3 West Milan 4 Lancaster

5 Mount Crescent

6 Twin Mountain 7 Mount Dartmouth 8 Mount Washington

2 Stark









NSN. 76430163822474