
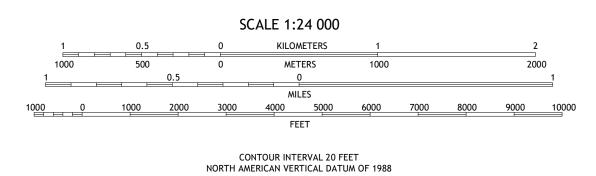


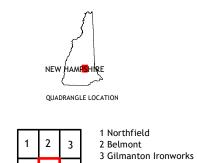
..FWS National Wetlands Inventory 1985 - 1986



C1



This map was produced to conform with the National Geospatial Program US Topo Product Standard.



ADJOINING QUADRANGLES

4 Penacook

5 Pittsfield

6 Concord 7 Suncook

8 Gossville



