
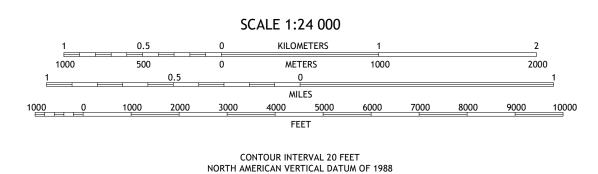


..FWS National Wetlands Inventory 1985 - 1986

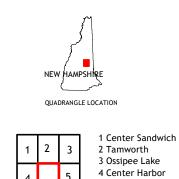


CJ

Grid Zone Designation



This map was produced to conform with the National Geospatial Program US Topo Product Standard.



ADJOINING QUADRANGLES

5 Tuftonboro

6 Laconia

7 West Alton

8 Wolfeboro



