


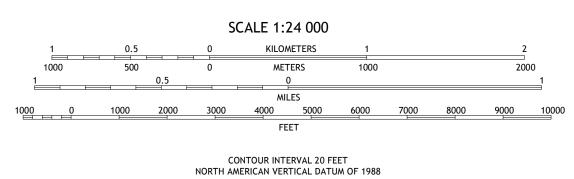
Wetlands...

..FWS National Wetlands Inventory 1985 - 2004

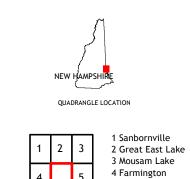


CJ

Grid Zone Designation



This map was produced to conform with the National Geospatial Program US Topo Product Standard, 2011. A metadata file associated with this product is draft version 0.6.18



ADJOINING QUADRANGLES

5 Sanford

6 Baxter Lake

8 Somersworth

7 Rochester





